


W. SPROTT AVE.



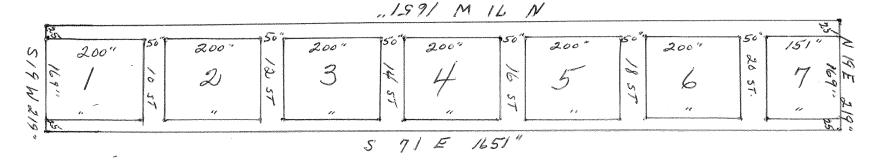
I.M.A.MOSSA RUGISTEPED PROFILE DOTAL ENGINEER OF THE STATE OF TEXAL, DO GETUROL IN ALL VAL ABOVE PLAT WAS MADE FROM A SURVIVIOUR OF THE COURSEON.

M. a. Mora

P. O. Bar 107 . In the Early Park 2015. Killelin, Jenas ALBERT SHULZE
LOT I, BLK. 32, ORIG.
TOWN OF KILLEEN, BELL CO., TEXAS
SCALE I": 40"

230

"Exhibit a"

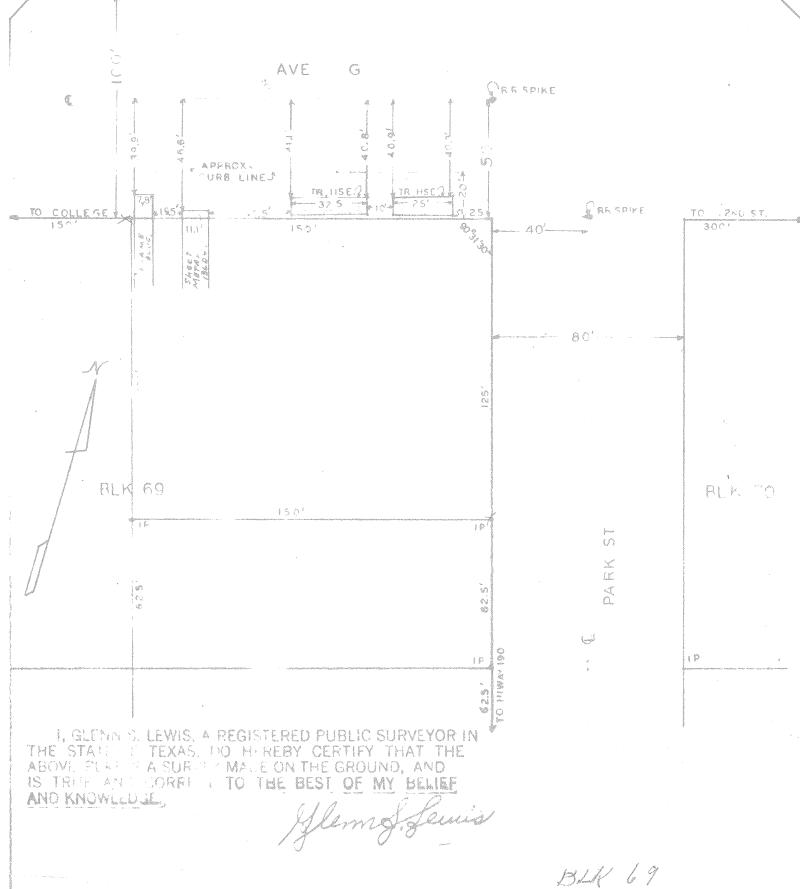


THE STATE OF TEXAS

COUNTY OF BELL

I

I, R. M. Cole of the County of Bell and State of Texas, hereby certify that the foregoing plat hereto attached and marked "Exhibit A" is a true and correct plat or subdivision of that certain 8 1/3 acres of land out of the H. C. McClung 640 acre survey in Bell County, Texas, being a portion of the James M. Harbour estate, and designated, distingusihed and described in the division of said James M. Harbour estate as Strip No. 6 drawn and set apart to Joseph Harbour and fully described by metes and bounds in the report of commissioner of partition in said estate as recorded in Book L page 555 Civil Minutes of the District Court and the same 8 1/3 acres conveyed to me by Joseph Harbour and wife by deed recorded in Vol. 139 page 402 Deed Records of Bell County, Texas, that the sale of all said lots or strips heretofore made by me was made with reference to the hereto attached plat and all sales hereafter to be made by me will be made with reference to said plat; and I have and hereby dedicate to the



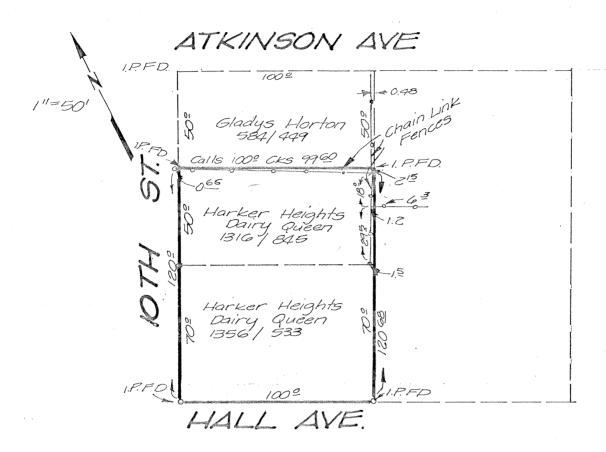
STANDARD SURVEYING CO.

138 Topeka Blvd. Phone LE 4-0373 SAN ANTONIO, TEXAS

SCALE I'-131920 10:19-5

LOCATION OF AVE. G & PARK ST. WITH ENCROACHMENTS.

CITY OF KILLEEN BELL CO. TEXAS



STATE OF TEXAS

KNOW ALL MEN BY THESE PRESENTS, that I, Roy L. Dunlap, Registered Professional Engineer, do hereby certify that I did cause to be surveyed on the ground the above described tract of land and to the best of my knowledge and belief the said description is true and correct.

IN WITNESS THEREOF, my hand and seal, this the 24th day of January, A.D., 1978.

Roy L. Dunlap, P.E.

FIELD NOTES

ALL THAT CERTAIN TRACT OR PARCEL OF LAND OUT OF THE J. R. SMITH SURVEY, ABSTRACT NO. 797, SITUATED IN BELL COUNTY, TEXAS, WITHIN THE CITY OF KILLEN, KNOWN AS LOTS 10 AND 11 OF BLOCK 2, R. M. COLE ADDITION (NO PLAT FOUND OF RECORD), AND DESCRIBED BY METES AND BOUNDS AS FOLLOWS:

BEGINNING at an iron pipe found for the Northwest corner of said Lot 10 on the South side of a 15 foot alley;

THENCE: South 72° 33' 00" East 100 feet to an iron pipe found for the Northeast corner of Lot 10, same being the Northwest corner of Lot II, continue same course and count, in all, 190 feet to an iron pin set for the Northeast corner of this tract in the East line of North 12th Street;

THENCE: South 17° 52'00" West 181.78 feet to an iron pin set for the Southeast corner of this tract at the intersection of said East line and the North line of Rancier Avenue (E. M. Hwy 439);

THENCE: North 71° 43' 25" West 90 feet to an "X" found in concrete for the Southwest corner of Lot II, same being the Southeast corner of Lot 10, continue same course and count, in all, 190 feet to an "x" found for the Southwest corner of Lot 10 and this tract;

THENCE: North 17° 52' 00" East 179.04 feet to the place of beginning and containing 34,277.91 square feet of land.

THE STATE OF TEXAS 1

♦ KNOW ALL MEN BY THESE PRESENTS: COUNTY OF BELL

THAT I, H. L. BURLESON, REGISTERED PUBLIC SURVEYOR No. 112 IN AND FOR THE STATE OF TEXAS, HEREBY CERTIFY TO THE BURGER KING CORPORATION, 5440 HARVEST HILL ROAD, SUITE 100, DALLAS, TEXAS 75230, THAT THIS PLAT HAS BEEN COMPILED FROM A SURVEY MADE ON THE GROUND APRIL 26-27, 1979. THIS IS A TRUE AND CORRECT REPRESTATION OF SAME AND COMPLIES WITH THE REQUIREMENTS PROVIDED BY BURGER KING TO THE BEST OF MY KNOWLEDGE AND JUDGEMENT. MY INVESTIGATION SHOWS THAT B. D. BLACK-WELL OWNS LOT 10 AND THAT LOT II IS A PART OF ROY HEGINBOTHAM'S ESTATE.

WITNESS MY HAND AND SEAL OF OFFICE, THIS THE 7th DAY OF MAY, A. D. 1979.



H. L. BURLESON PRIMARY BENCH MARK

— Description of Individual Tracts

LOT 10

BEGINNING at an iron pipe found for the NW corner of Lot 10 on the S. side of a 15 ft. alley;

S 72° 33' E 100 ft. to an iron pipe found THENCE: for the NE corner of Lot 10, same being the NW corner of Lot II;

THENCE: S 17° 52' W 180.48 ft. to an "X" found in concrete for the SE corner of this tract in

THENCE: N 71° 43' 25" W .100 ft. to an "X" found for the SW corner of this tracts

THENCE: N 17°52' E 179,04 ft, to the p.o.b.

and containing 17,976.55 sq.ft.

LOT

A-24 (859.91) RR Spiked

BEGINNING at an iron pipe found for the NE corner of LOT 10, same being the NW corner of Lot II on the S. side of a 15ft. olley;

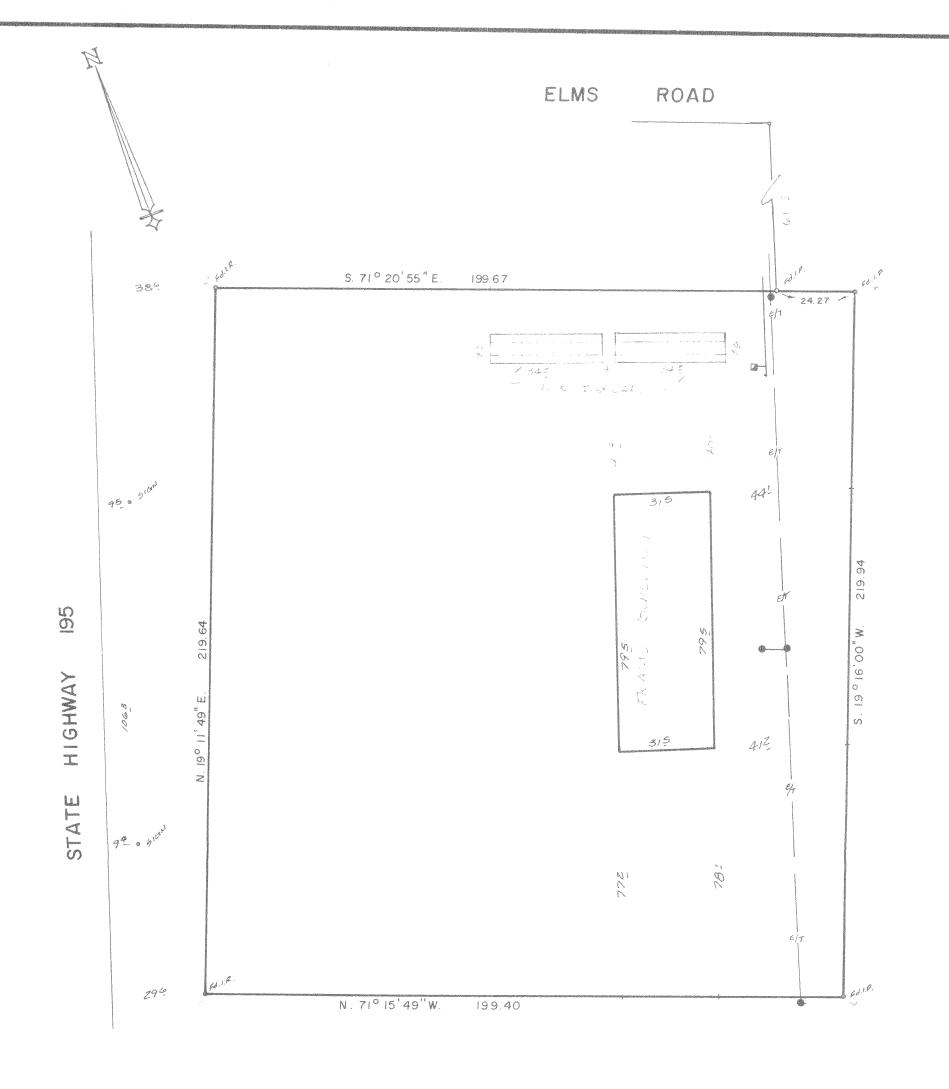
S 72° 33' E 90 ft to an iron pin set for the THENCE. NE corner of this tract in the W. side of N. 121h ST.;

THENCE: S 17° 52' W 181.78 ft., with said W. line, to an iron pin set for the SE corner of this tract in the N. line of Rancier Ave.;

THENCE: N 71° 43' 25" W 30 ft. to an "X" found in 77 concrete for the SE corner of Lot 1/0, same / being the SW corner of this;

THENCE N 17° 52' E' 180.48 ft. to the p.o.b. and containing 16,301.36 sq. ft.

S 72° 33' 00"E 2/13 572° 33'E 100' S72°33'E 90' - AC BLOCK MAPS UPDATED 11-16-79 SHORT F PI COMM. SISH USED CAR LOTE CONC. BLOCK COMMERCIAL BLI WASHERTERIA GRAVE: FARK NG LOT TAX MAP No. 700-2 15 9 TAX MAPINO. 70C-9 TAX MAP No 700-8 BLDG. RES. TYPE TONC. BLCK \geq 413 ng COMM. BLDG ____ C 0 (CAFF: \bigcirc : 30.1 GRAVEL ASPHALT PARKING LOT PARKING QQ % ہ لیا۔ \sum_{α} 20.8 505 CONC. DRIVE HAY N 71°43' 25" W 100 N71243 25"W GHE & BUFFER RANCIER AVENUE



Jace Whitele

1.007 ACRES PART OF THE A. WEBB SURVEY ABSTRACT NO. 857

KILLEEN. BELL COUNTY, TEXAS

HELL & ASSOCIATES, ENGINEERING & SURVEYING

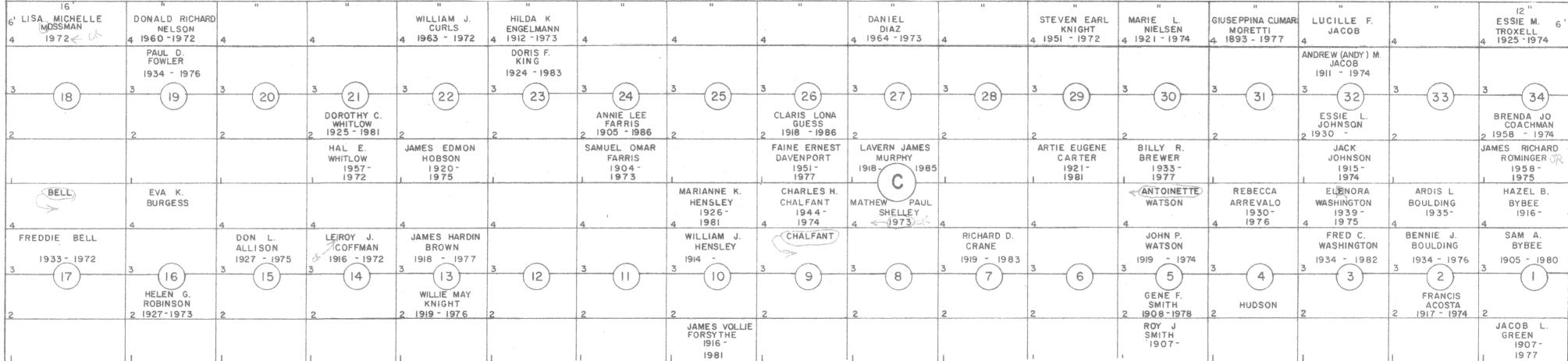
Temple

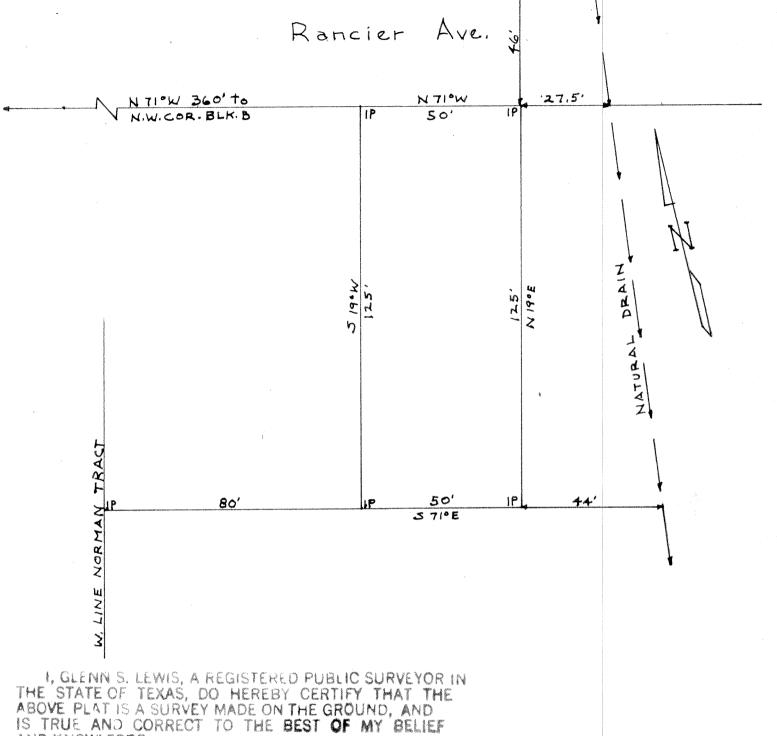
NG.

DEVELOPER:

Killeen

DATE: AUG. 90 SCALE: DRAWN BY: REF. NO. 595/77 DWG. NO. 4284-B





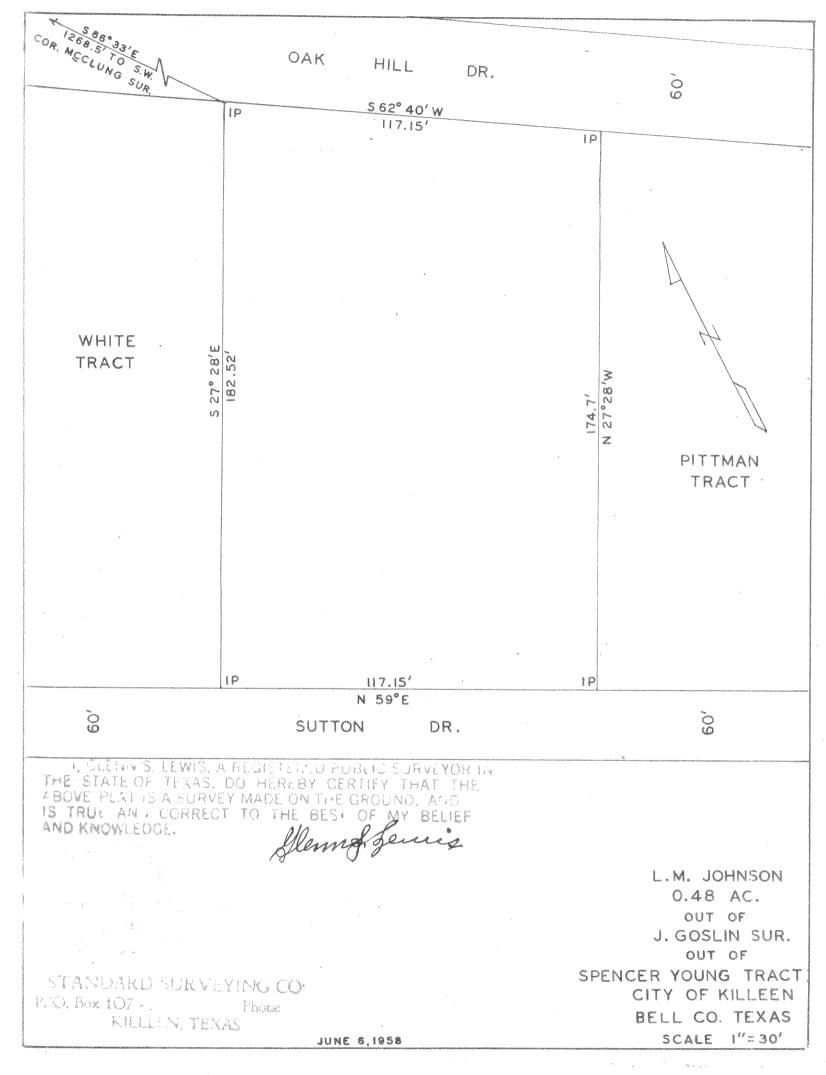
AND KNOWLEDGE

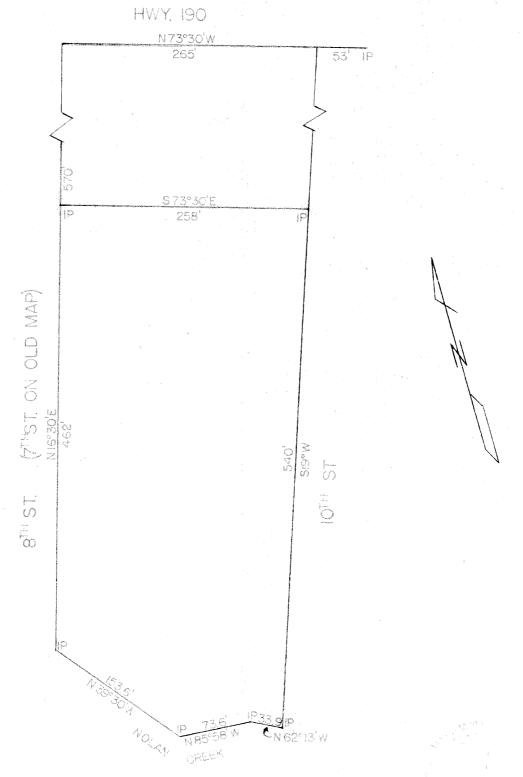
STANDARD SURVEYING CO Phone ME 4-4036 P. O. Box 107 . KILLEEN, TEXAS

B.A. & D.M. NORMAN DR. WA ROACH Lot 6 BIK. B Spofford Add. outof W. 1 A. Thompson Sur. city of Killean Bell Co. Texas Scale 1"= 30'

May 28, 1959

6'	1901 - LYKINS 1901 - WILLIAM H. 12'	ROBERT E. KRAEFT 1896- 1985	JAMES BENJAMIN 1926 - 1974	4	RENEE" MARIE DUNN 1954 - 1976	4	CHARLES R. MACK 1970- 4 1974	THELMA G. WYATT 1914 -	JOHN R. BUNCH 1955- 4 1974		KENNETH O. WARREN 1937 - 4 1986	4	4	NAKAKO BABB 1923-	4	12'
3 18	3 (19)	URSULA K. WYATT 1922 - 1976 3 20 JOHN T. WYATT	3 21 ETHYL L. LORNSON 2 1916 - 1985	3 (22)	3 23	3 24	3 (25)	ORVISS J. WYATT 1910 - 1975 3 26	MINNIE I BUNCH 1923 - 1979 3 27 JOHN L. BUNCH 2 1925 -	3 28 ADELE L. GOODE 2 1923 - 1976	YSMAEL A. TERSERO 1934 - 1975 3 29 LILLIAN A. JOHNSTONE	3 VELMA M. ISGITT 2 1905 - 1976	JAMES E. BABB 31950 - 1980 31	WILLIAM D. BABB 1926-3 3 32 CLARA L. GRASHAM 2 1923 **	3 TED L. HARRINGTON 2 1917 - 1975	3 (34)
RUTH H. NELSON 1901- 1 1974		EVELYN WALL 1903- 1 1978	CLARENCE E. LORNSON 1910 - 1 1983 EDITH E. CHLADA 1927 - 1974	-	4	4	MICHAEL FE STATON 1974- 1 1976	IRA O. ASHWORTH 1926 - 1 1986 MAHON U. NEELEY 1909 - 1977	BUNCH D	GOODE CRAIG S. MARTIN 1954 - 1975	THOMAS A JOHNSTONE 1913 - 1 1974	WARREN ISGITT 1912-	CEBERN L. SMASHEY 1921 - 1 1974	VIRGIL L. GRASHAM 1920- 1 1975 TOSHIKO STEWART 1930-	ESTER M. HAMILTON 1906- 1 1984 CLYDE W. HAMILTON 1901- 1978	
3 17	3 (16)	KAROLINA HERTEL 1900 - 1979 3 15 KAROLINA M WRIGHT 2 1926 -	3 (14)	3 (13) AUSTIN ELWOOD COOK 2 1911 - 1975		3 11	3 (10)	3 9	R. E. CALEY, SR. 1915 - 1977 3	MARTIN 1934 - 3 7 EMERY E. MARTIN 2 1930 -1978	3 6	MAMIE JOANNA WOOLEY 1974 3 5 ALBERT LEE BALDWIN 2 1962 - CK	3	V.C. STEWART 1931 - 1977 3 3	3 2	MARY FRANKLIN 2 1931-
EARNEST (POPS) F. HAMIL 1917- I 1974		TED H. WRIGHT 1913- 1 1983		WILLARD SCOTT 1927 - 1 1976	ARTHUR J. LANCASTER 1913 - 1 1985	FRANK L. HARMON 1897- 1 1975		JOHN E. PICKELSIMER 1923- L 1976				EMMA JOYCE BALDWIN 1963-		CURTIS YARBOROUGH OF 1931 - 1 1972		BILLY J. FRANKLIN 1931- 1972





I, M. A. MOSS, A REGISTERED PROFESSIONAL ENGINEER OF THE STATE OF TEXAS, DO CERTIFY THAT THE ABOVE. PLAT WAS MADE FROM A SURVEY OF THE SITE, AND IS CORRECT TO THE BEST OF MY BELIEF AND KNOWLEDGE.

M.a. Mosse.

STANDARD SURVEYING CO.
504 AVE. J PHONE 2101
KILLEEN, TEXAS

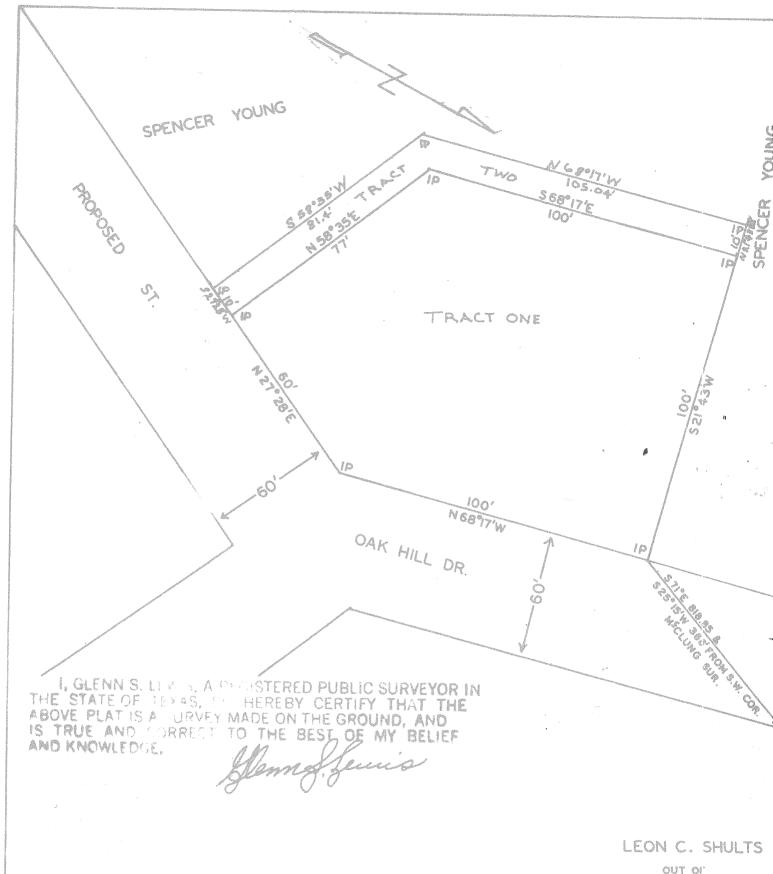
EMMETT FARMER

S. PART OF OUT LOT 145,

2.98 AC MORE OR LESS, ORIG.

TOWN OF KILLEEN, BELL. CO., TEXAS

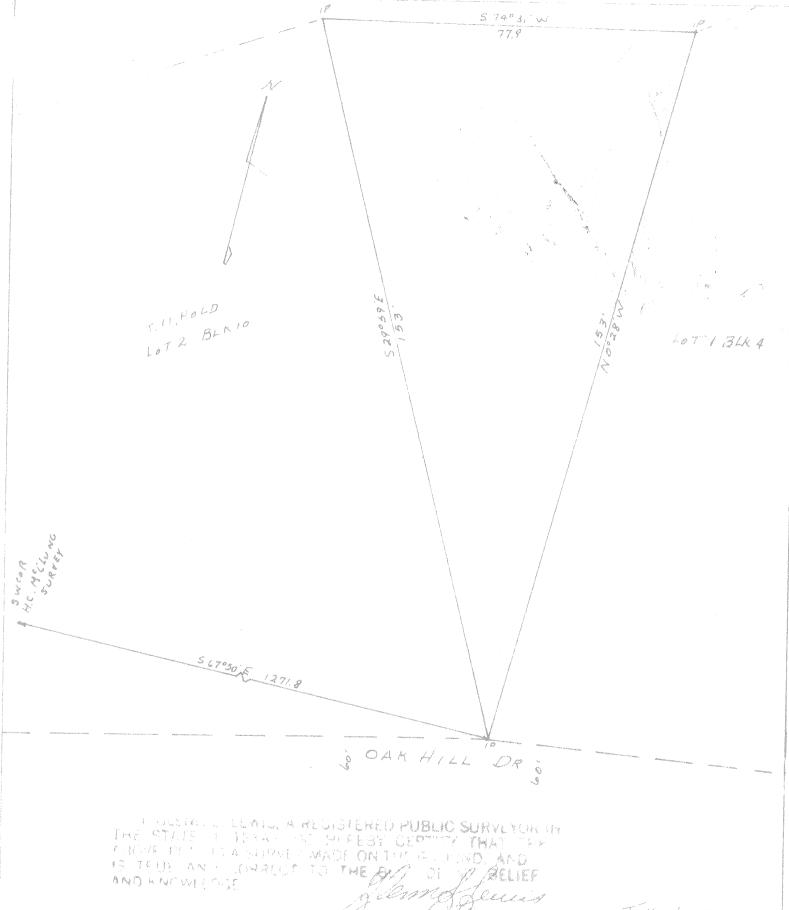
SCALE 1"= 100"



STANDARD SURVEYING CO-E. Q. Box 107: Phone KILLEEN, TEXAS

TRACT 2- FEB. 10, 1959 REVISED JULY 2,1958 SPENCER YOUNG TRAC
OUT OF

J. GOSLIN SURVEY
CITY OF KILLEEN
BELL CO. TEXAS
SCALE I''= 30'



CONDANCE OF WAS AS

22 D. P. K. 28 3 2

SUNE 12 COL

THE SUPPLEMENT

WARDE EAST

T.H. HOLD
FROM

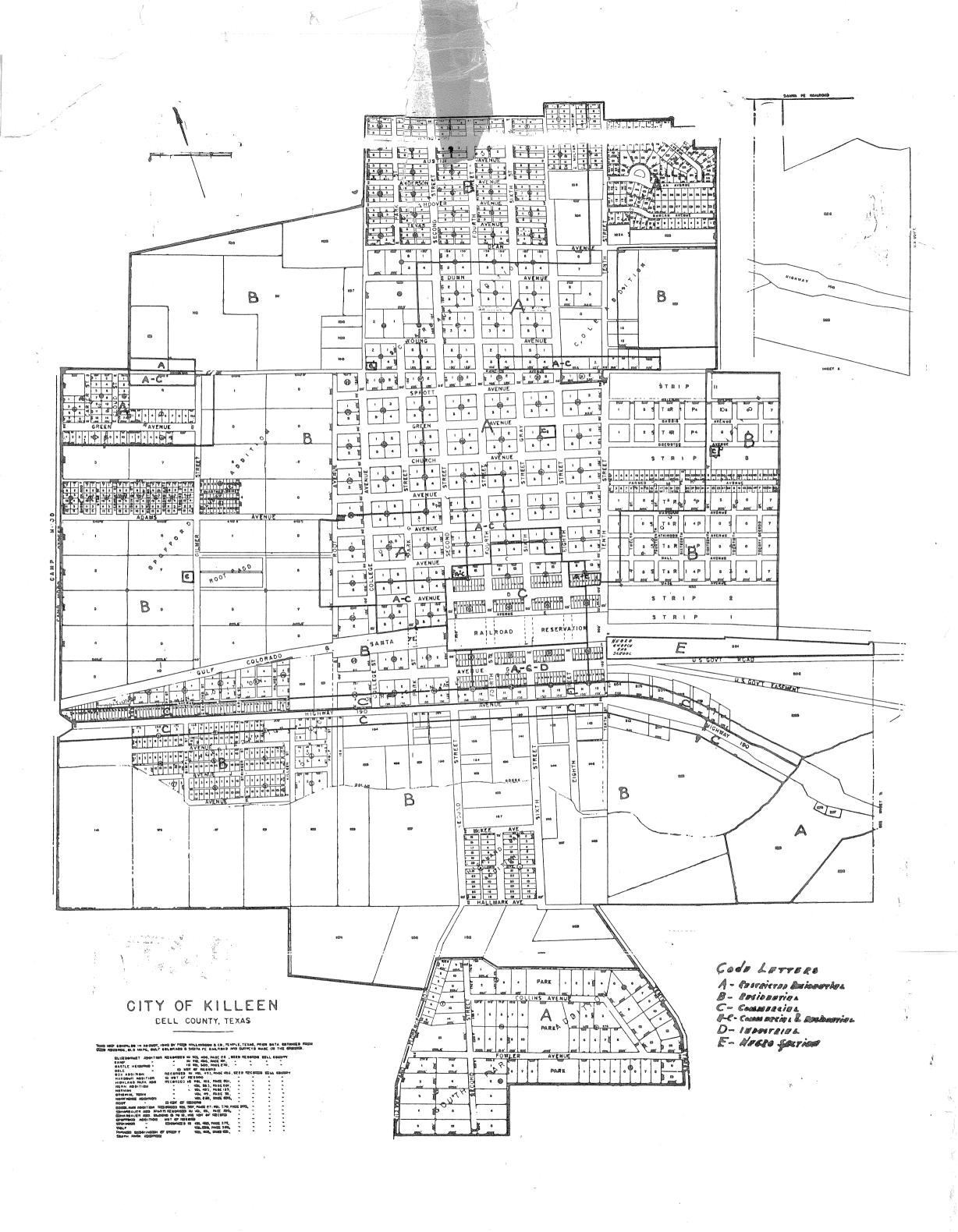
SPENCER YOUNG ESTATE

0.13 AC MOREOPLESS

H.C. M. CLUMG SURVEY
C. TY OF KILLER

BELL COUNTY TEXAS

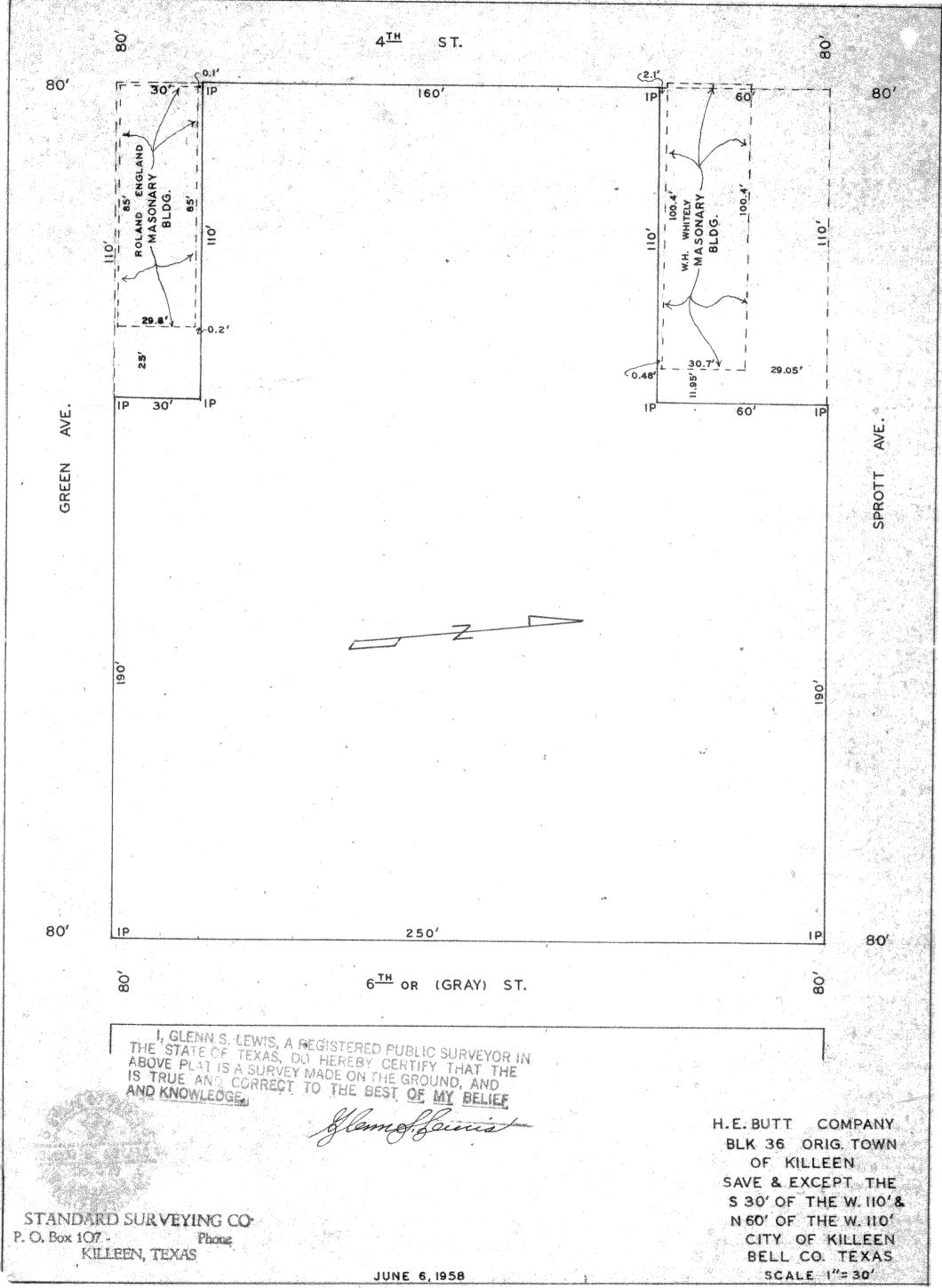
5 CALE 1" 20"

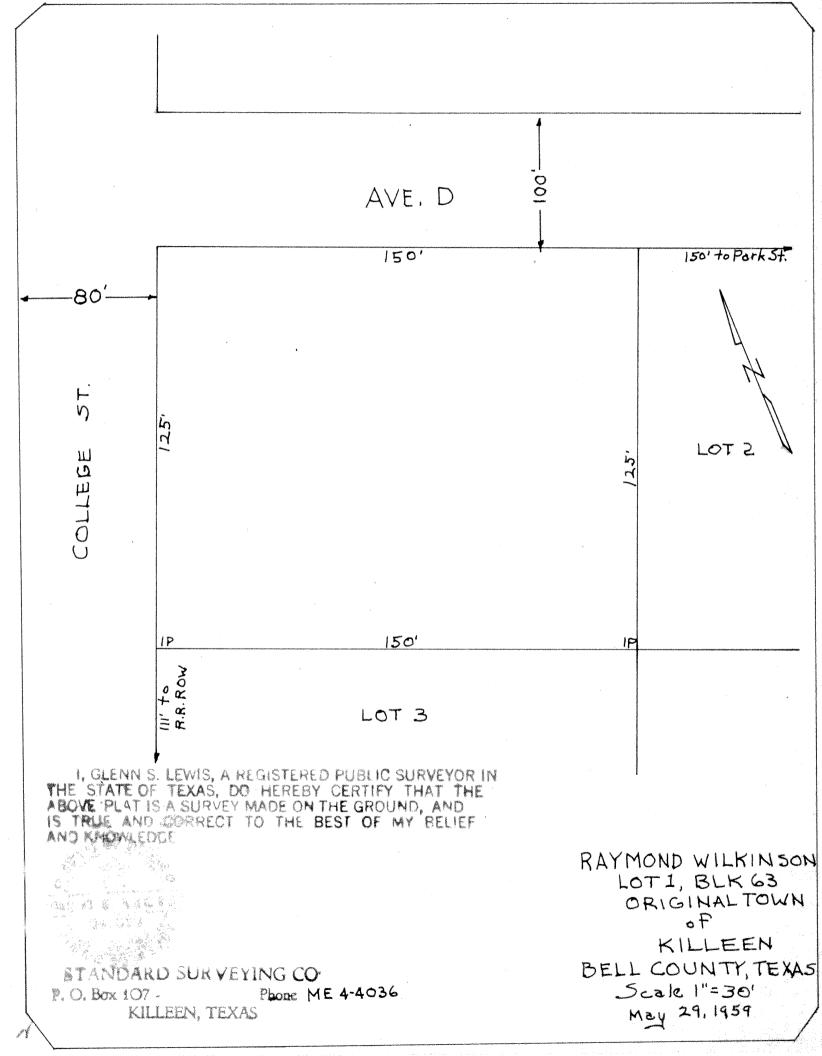


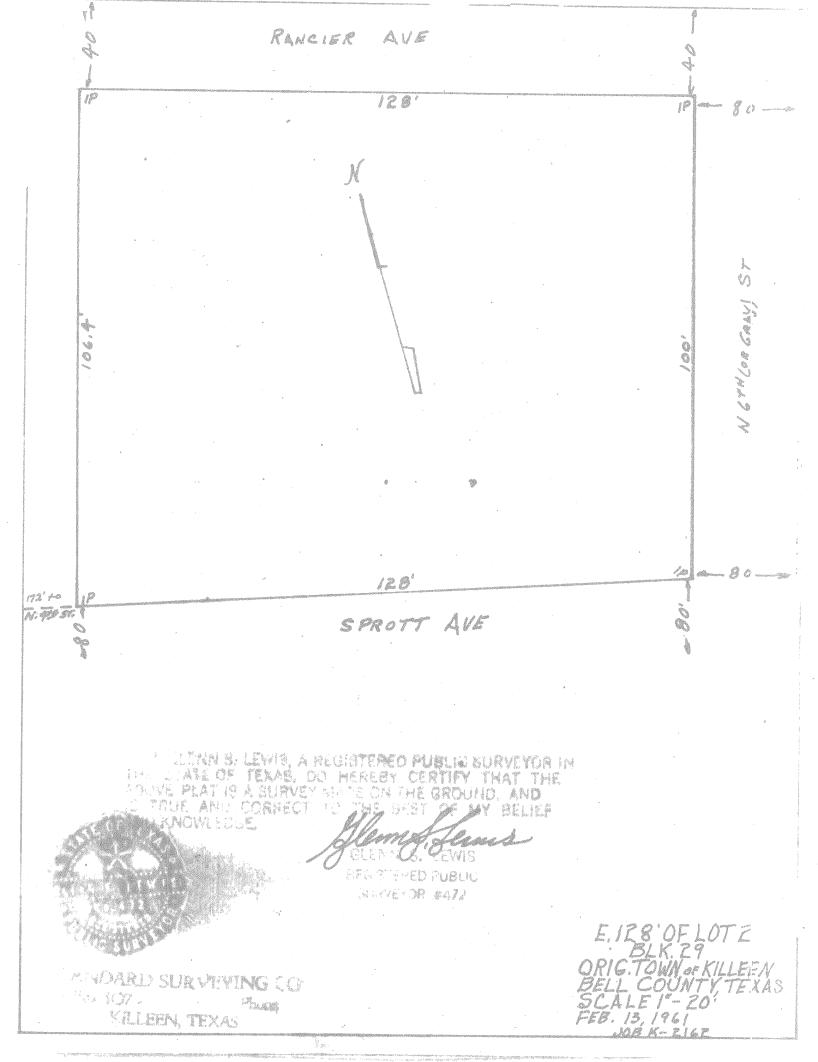
Elso of my official 3 of at ren of

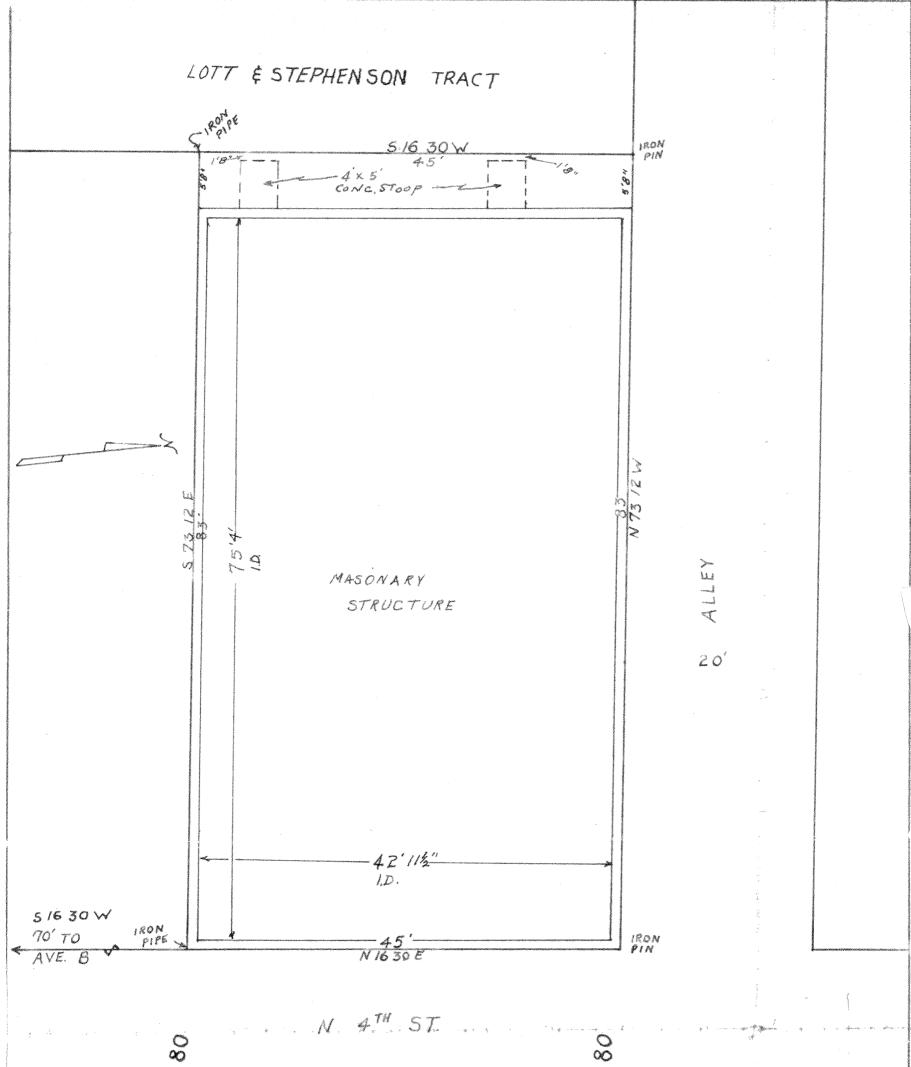












THERE ARE NO ENCROACHMENTS ON THIS LOT & THE

I, GLENN S. LEWIS, A REGISTERED PUBLIC SURVEYOR IN THE STATE OF TEXAS, DO HEREBY CERTIFY THAT THE ABOVE PLAT IS A SURVEY MADE ON THE GROUND, AND IS TRUE AND CORRECT TO THE BEST OF MY BELIEF AND KNOWLEDGE.

GLENG S. LEWIS
REGISTERED PUBLIC
SURVEYOR #472

STANDARD SURVEYING CO

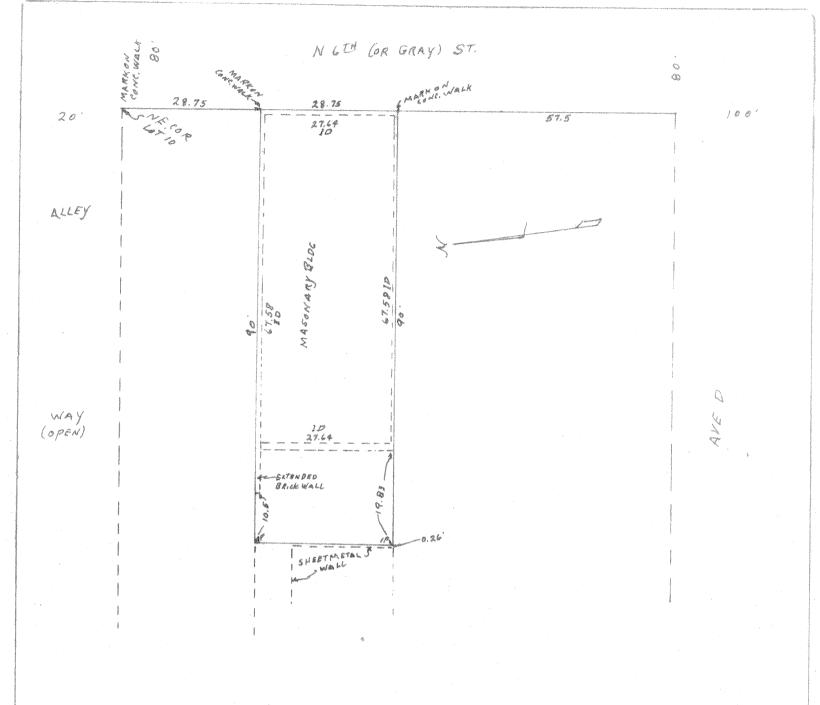
P. O. Box 107 - Phone ME 4-4221

KILLEEN, TEXAS

MISS ETHEL BISHOP

\$
MRS. EXA DAVIS
E. 83' OF THE N. 45'
LOT 4 BLK. 1
ORIG. TOWN OF KILLEEN
BELL COUNTY, TEXAS
SCALE I"-10'
JUNE 3, 1960
BLDG, FINAL MAY 11,1961

JOB K-2056 & K-2220



I, GLENN S. LEWIS, A REGISTERED PUBLIC SURVEYOR IN THE STATE OF TEXAS, DO HEREBY CERTIFY THAT THE ABOVE PLAT IS A SURVEY MADE ON THE GROUND, AND IS TRUE AND CORRECT TO THE BEST OF MY BELIEF AND KNOWLEDGE.

GLENN S. LEWIS
REGISTERED PUBLIC

JUNE 12,1962

SURVEYOR #472

STANDARD SUKVEYING CO-P. O. Box 107 - Phone

KILLEEN, TEXAS

JOB # K- 2657

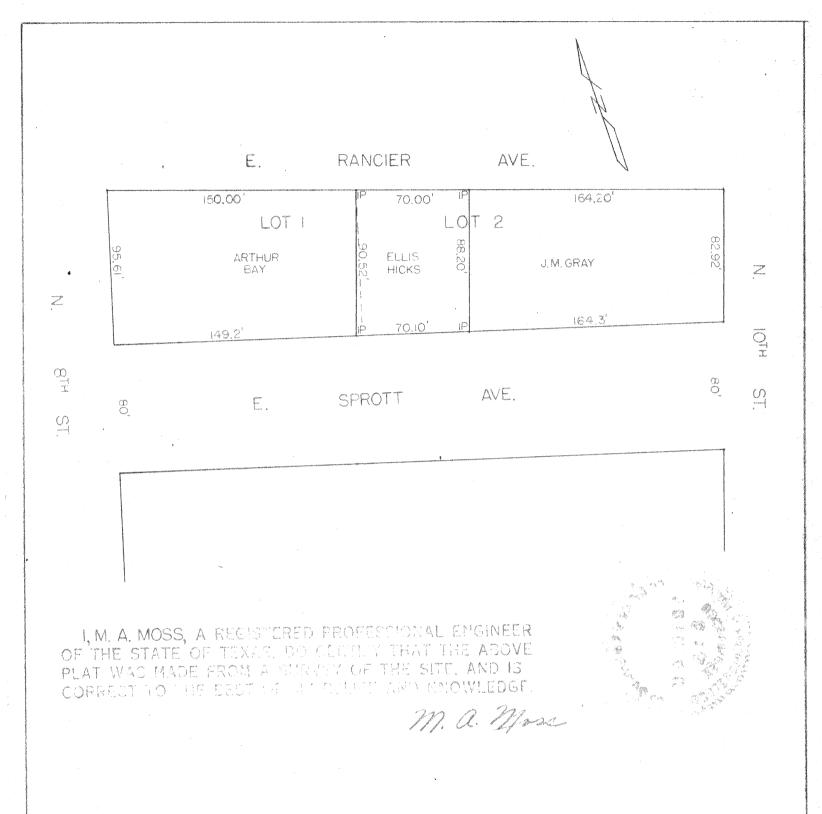
PART OF LOTS 8,9\$10

BLOCK 10

ORIG. TOWN OF KILLEEN

BELL COUNTY, TEXAS

and the second s



STANDARD SURVEYING CO-P. Q. Box 107 - 913 S. College Phone 2101 KILLEEN, TEXAS CORRECTION PLAT
BLK. 31, ORIG.
TOWN OF KILLEEN, BELL CO., TEXAS
DATE SEPT. 15, 1955 SCALE 1"= 60"





STATE OF TEXAS COUNTY OF BELL

IN KNOW ALL MEN BY THESE PRESENTS, that I, Galef. Mitchell, Registered Public Surveyor, do hereby certify that I did cause to be surveyed on the ground part of Lot 1 & Part of Lot 2. Block 39, Original Town of Killeen, Killeen,

Bell County, Texas, and the improvements erected thereon, and to the best of my knowledge and belief there are no encroachments of any nature whatsoever, other than as shown hereon, and a stake was placed at each corner. I further certify that the lacetion of the building on the site is in accordance with the recorded plat with regard to the front set-back, side line clearance, and the rear yard, unless shown otherwise on the above plot plan.

IN WITNESS THEREOF, my hand and seal, this the 27th day of December, A. D., 1979.

Ale E. Mittell Registered Public Surveyor

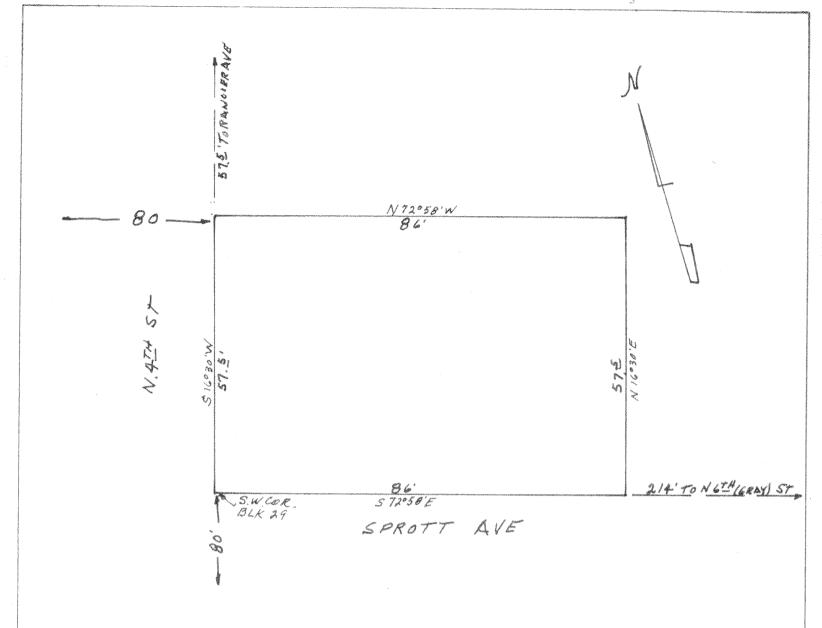
CHURCH ST.



Subdivision of Part of Lot I & Part of Lot 2, Block 39, Original Town of Killeen, Killeen, Bell County, Texas. Recorded in Vol. 176/449, Deed Records Bell County, Texas.

WATWOOD - MITCHELL - MILLER INC. KILLEEN, TX. 1040-C

Dec. 27, 1979 1"=20" F.B. 520/14-76



THE SURVEYOR ON THE SURVEYOR ON THE GROUND, AND UNKNOW FOR A SELECT THE CHARLES OF THE GROUND, AND UNKNOW FOR A SELECT THE GROUND, AND UNKNOW FOR A SELECT THE GROUND, AND THE GROUND FOR A SELECT THE

GLENN SELEWIS
HEGISTERED PUBLIC
HENVEYOR #472

DONAHUE ESTATE

S.57.5'OF THE W. 86'

LOT 1, BLOCK 29

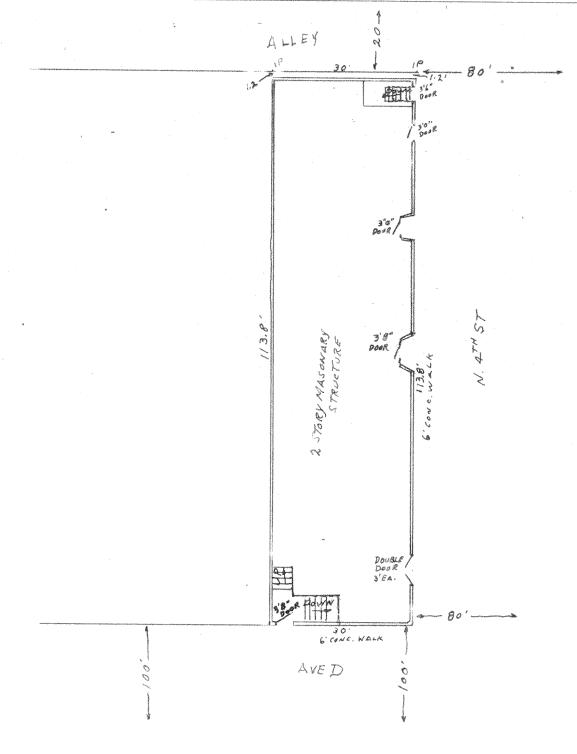
ORIG.TOWN OF KILLEEN

BELL COUNTY, TEXAS

SCALE 1"-20'

FEB. 13, 1961 SOB K-2162A

STANDARD SUBVETING COPP U. Box 10% Phase KELLEN, 17/2



I, GLENN S. LEWIS, A REGISTERED PUBLIC SURVEYOR IN THE STATE OF TEXAS, DO HEREBY CERTIFY THAT THE ABOVE PLAT IS A SURVEY MADE ON THE GROUND, AND IS TRUE AND CORRECT TO THE BEST OF MY RELIEF AND KNOWLEDGE.

> GLENN S' LEWIS REGISTERED PUBLIC SURVEYOR #472

STANDARD SURVEYING CO.

P. O. Box 107

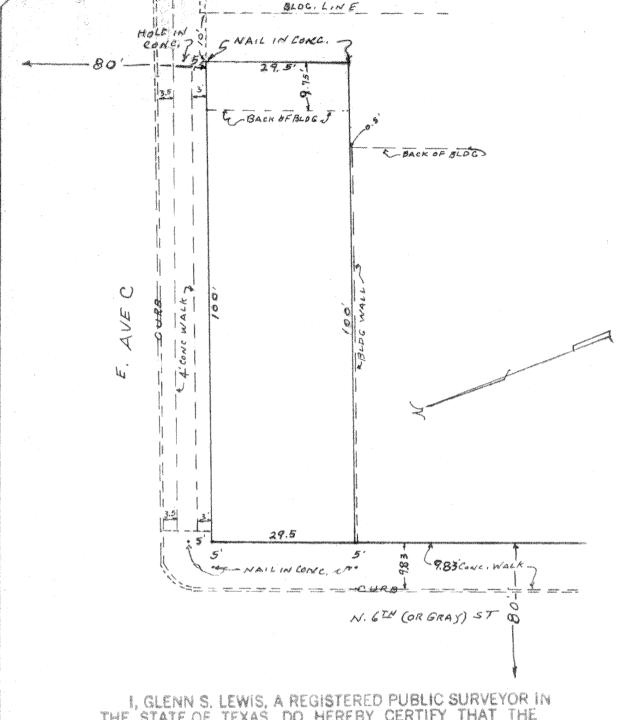
· 8 DONC ME 4-422/

KILLEEN, TEXAS

JOB = K 137 6 7 2446

CHK. 2-8-62 SUR. 3-15-54

RATLIFF BLDG LOT-10 BLOCK 9 ORIG. TOWN OF KILLEEN BELL COUNTY, TEXAS SCALE /" - 20.



I, GLENN S. LEWIS, A REGISTERED PUBLIC SURVEYOR IN THE STATE OF TEXAS, DO HEREBY CERTIFY THAT THE ABOVE PLAT IS A SURVEY MADE ON THE GROUND, AND IS TRUE AND CORRECT TO THE BEST OF MY BELIEF AND KNOWLEDGE.

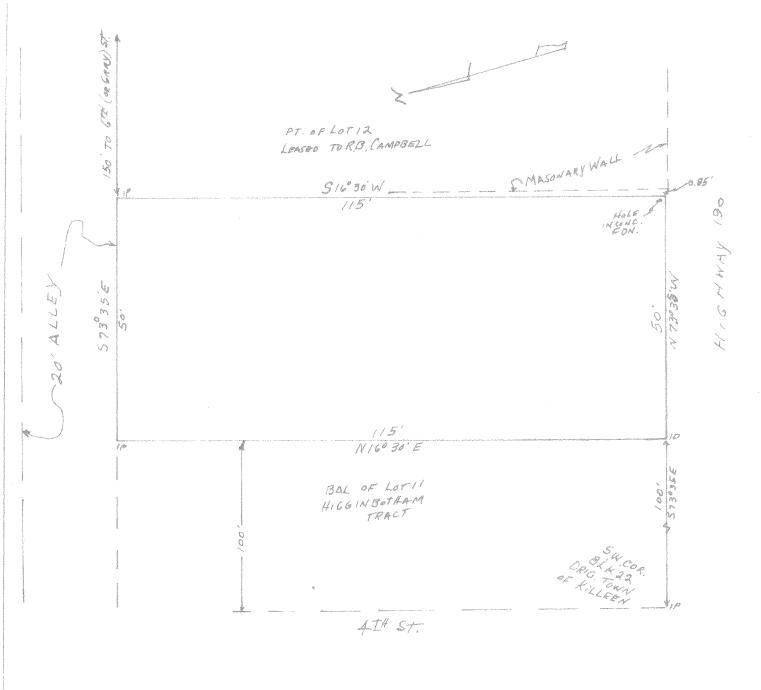
GLENN S. LEWIS
REGISTERED PUBLIC
SURVEYOR #472

STANDARD SURVEYING COPP. O. Box 107 - Phone

KILLEEN, TEXAS

NOV. 11, 1960

H.A. SANDERFER
THE N. 29.5 FEET
OF THE W. 100 FEET
LOTII, BLOCK II
ORIG. TOWN OF KILLEIN
BELL CO. TEXAS
SCALE 1"-20'
JOB K2142



THE STATE OF TEXAS, DO HEREBY CERTIFY THAT THE ASOVE CLASS A SURVEY MADE ON THE GROUND, AND AND KNOWLEDGE.

glena GLENN'S, I FWIS

REGISTERED PUBLIC

SURVEYOR #472

OLIN A. HIGGINBOTHAM 70

R.B. CAMPBELL

E. SOFEET OF

LOTH BLOCK 22

ORIGINAL TOWN OF KILLEEN

BELL COUNTY, TEXAS SCALE 1 20

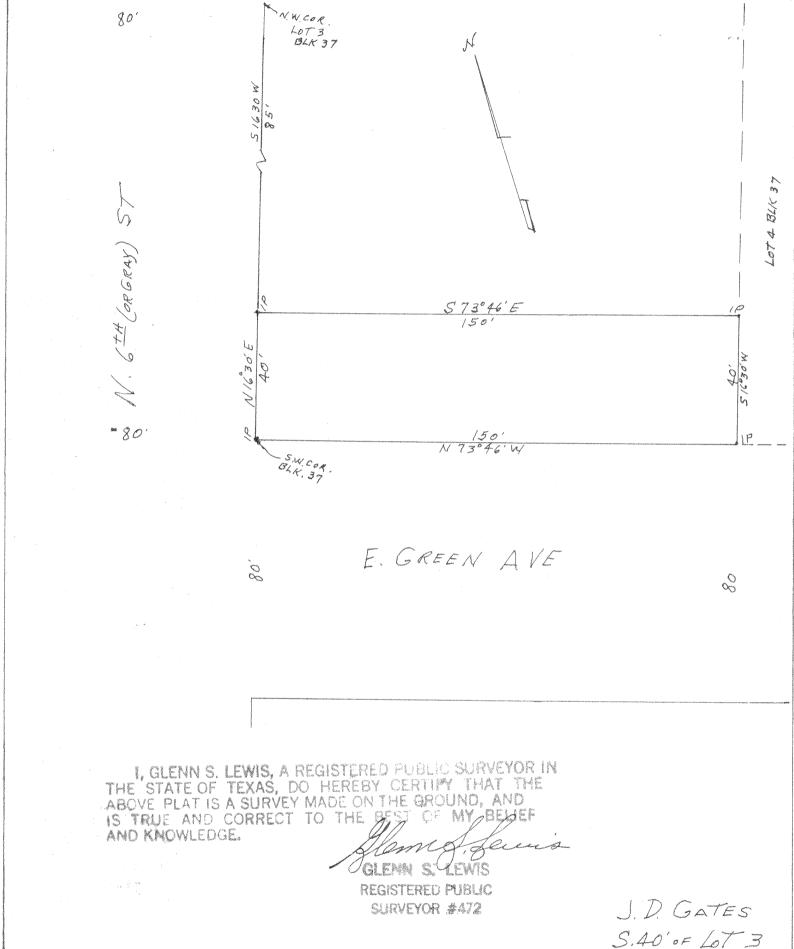
JOB 4K-2106

CHK JUNE 12,1962

STANDARD SUKVEYING UZ P. O. Box 107 -

KHIFEN TOYAS

Sur JULY 22,1466



P. O. Box 107 - Phone MF 4-422/
KILLEEN, TEXAS

J. BH K 25 20

MAR.14,1962

J. D. GATES

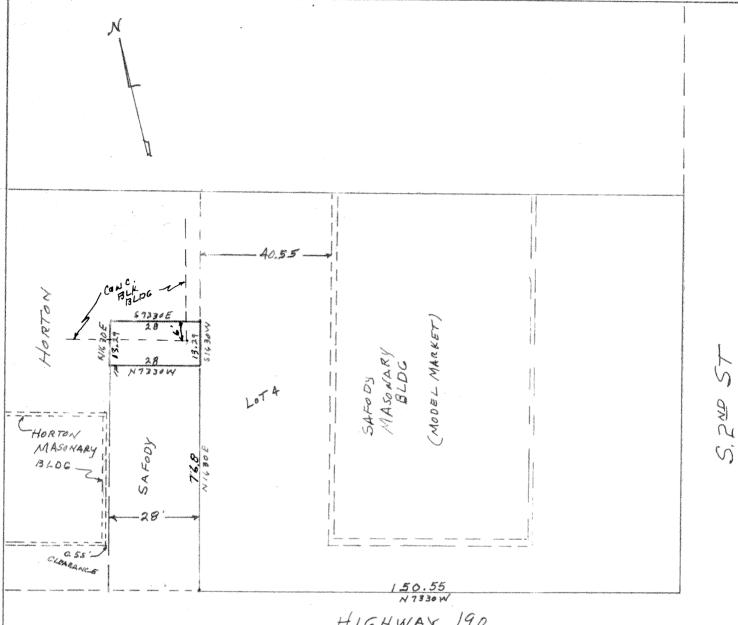
S.40' OF LOT 3

BLOCK 37

ORIG. TOWN OF KILLEEN

BELL COUNTY, TEXAS

SCALE 1'-30



HIGHWAY 190

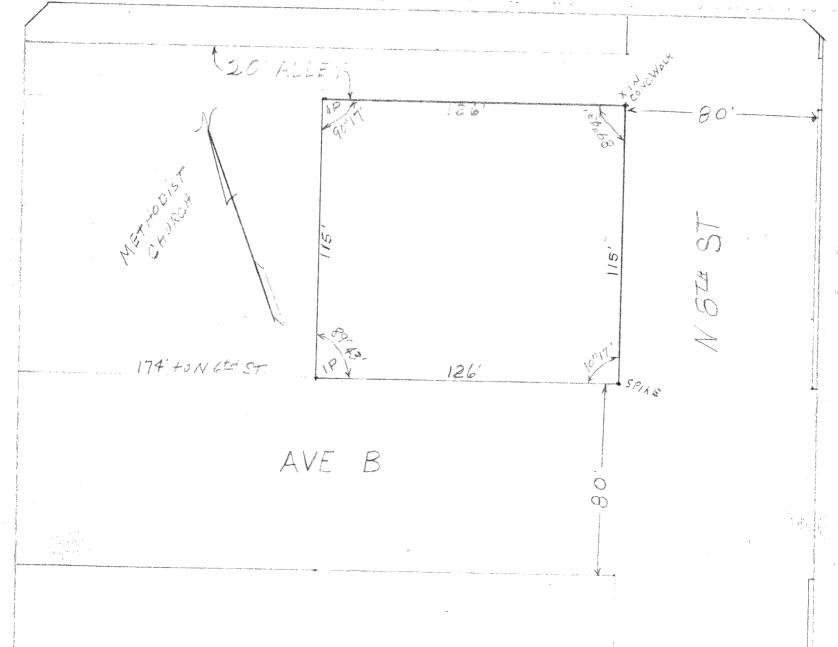
I, GLENN S. LEWIS, A REGISTERED PUBLIC SURVEYOR IN THE STATE OF TEXAS, DO HEREBY CERTIFY THAT THE ABOVE PLAT IS A SURVEY MADE ON THE GROUND, AND IS TRUE AND CORRECT TO THE SEST OF MY SELIES AND KNOWLEDGE.

> REGISTERED PUBLIC SURVEYOR #47%

STANDARD SURVEYING CO Proper ME4-422/ P. O. Pox 107 -KILLIAN, TEXAS

APR 25, 1961

JOE SAFODY A.D. HOR TON PART OF LOT3 BLOCK 70 ORIGINAL TOWN SCALE 1"-30" BELL



I. GLENN S. LEWIS, A REGISTERED PUBLIC SURVEYOR IN THE STATE OF TEXAS, DO HEREBY CERTIFY THAT THE ABOVE PLAT IS A SURVEY MADE ON THE GROUND, AND IS TRUE AND CORRECT TO THE BEST OF MY BELIEF AND KNOWLEDGE.

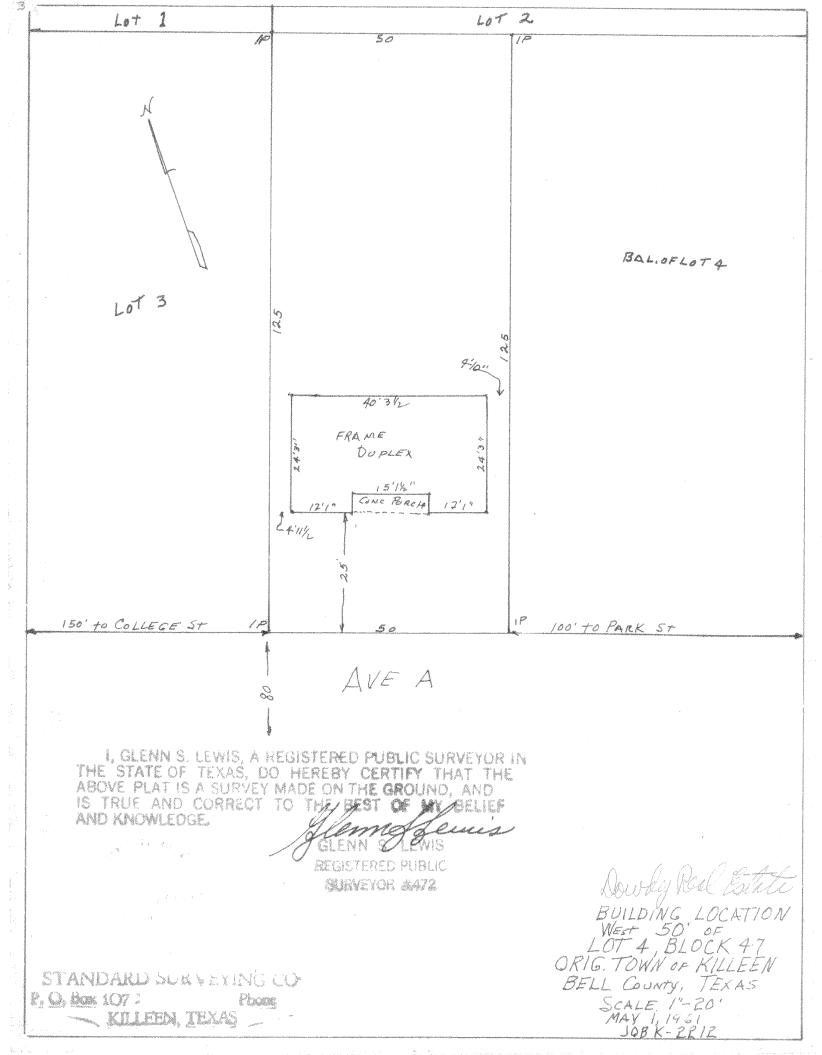
MODERN FOOD STORE E. 126 feet of Lot 4 Block 3


Original Town of Killeen Bell County, Texas

Scale 1" 401

August 11, 1958

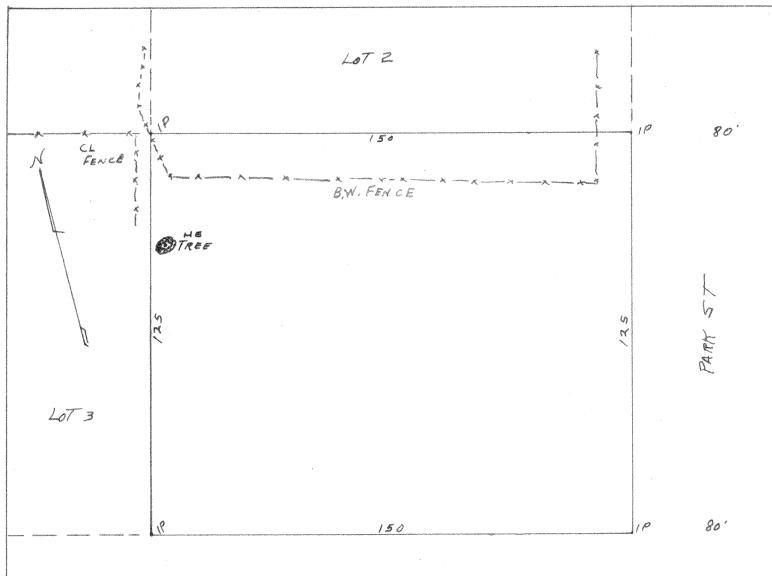
STANDARD SURVEYENG CO P. O Pox 107 -ELLUTHE ME 4-4036 KILLELN, TINAS





KILLERN, TEXAS MAY 22, 1962 JOB#K-2633

OFKILLEEN BELL GUNTY, TEXAS SCALE 1"- 30'



AVE B

I, GLENN S. LEWIS, A REGISTERED PUBLIC SURVEYOR IN THE STATE OF TEXAS, DO HEREBY CERTIFY THAT THE ABOVE PLAT IS A SURVEY MADE ON THE GROUND, AND IS TRUE AND CORRECT TO THE BEST OF MY BELIEF AND KNOWLEDGE.

> GLENN S. LEWIS REGISTERED PUBLIC SURVEYOR #472

STANDARD SURVEYING CO P. O. Box 107 -

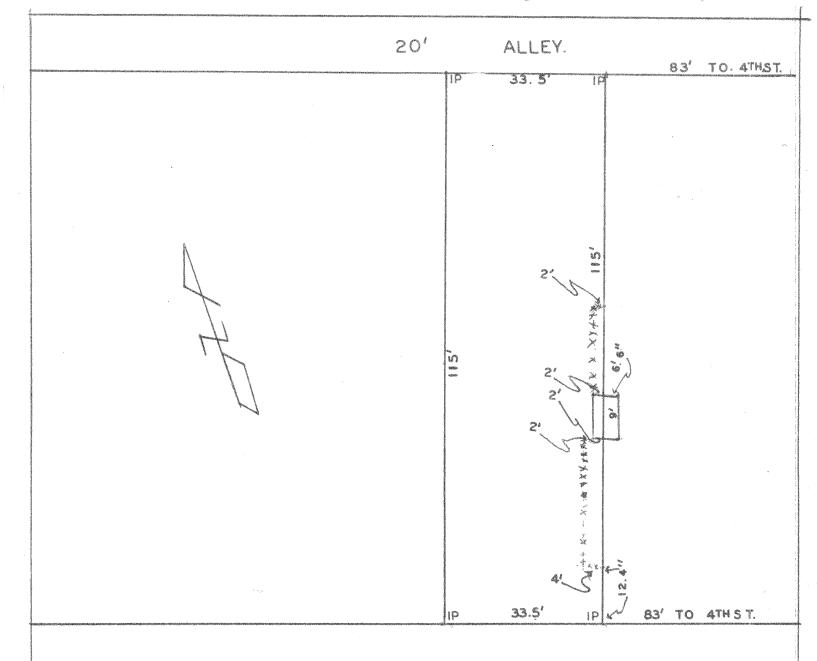
KILLEEN, TEXAS

JOB K- 2637

Phone ME4-4221

MAY 28,1962

LOT 4. BLOCK 54 ORIG. TO WN OF KILLEEN CITY OF KILLEEN BELL GUNTY, TEXAS SCALE /" - 30'



AV E.

В.

801

THE STATE OF TEXAS, DO HEREBY CERTIFY THAT THE ABOVE PLAT IS A SUPVEY MADE ON THE GROUND, AND IS TRUE AND CORRECT TO THE BEST OF MY BELIEF AND KNOWLEGGE.

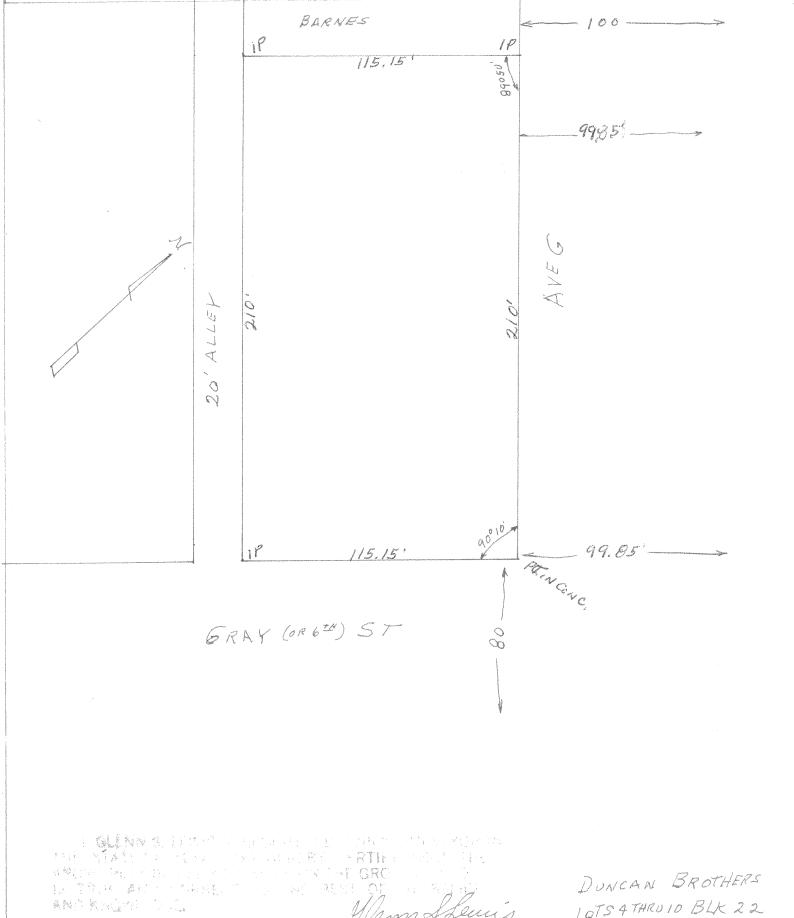
Ray Lott
E. 33.5 feet og
the West 67 feet of
Lot 4 Block l
Original Town of Killeen
Bell County, Texas

Soale 1" - 201

September 30, 1958

STANDARD SURVEYING CO-

P. O. Box 107 -KILLEEN, TEXAS



P. G. Box 1 The Street Control of the Street

K19/4 69

DUNICAN BROTHERS

LOTS 4 THRU 10 BLK 22

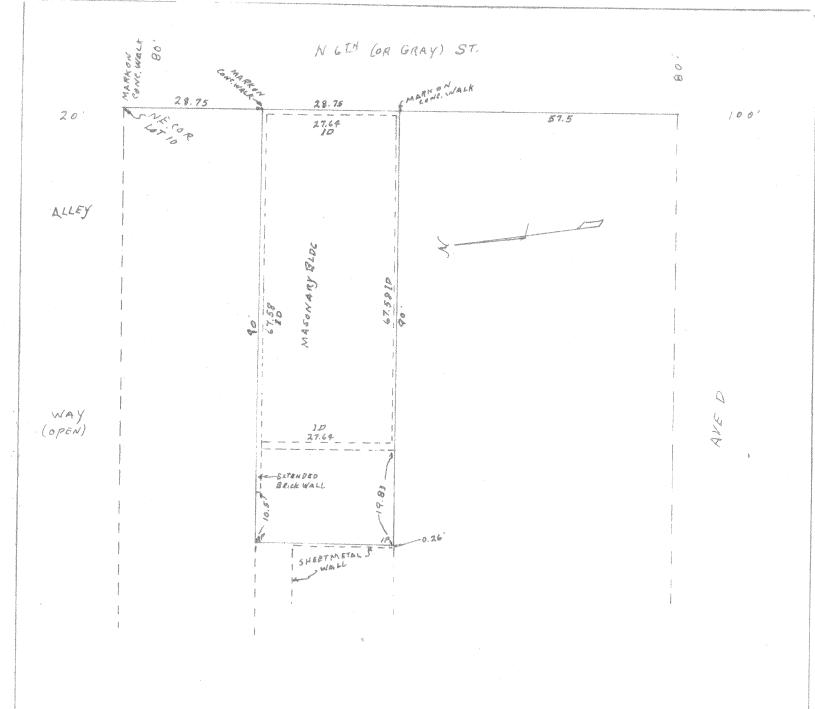
ORIG. TOWN

CITY OF KILLEEN

BELL CO., TEXAS

SCALE 1"-40'

NOV. 24, 1959



I. GLENN S. LEWIS, A REGISTERED PUBLIC SURVEYOR IN THE STATE OF TEXAS, DO HEREBY CERTIFY THAT THE ABOVE PLAT IS A SURVEY MADE ON THE GROUND, AND IS TRUE AND CORRECT TO THE BEST OF MY BELIEF AND KNOWLEDGE.

> GLENN S. YEWS FEGISTERED PUBLIC

SURVEYOR #472

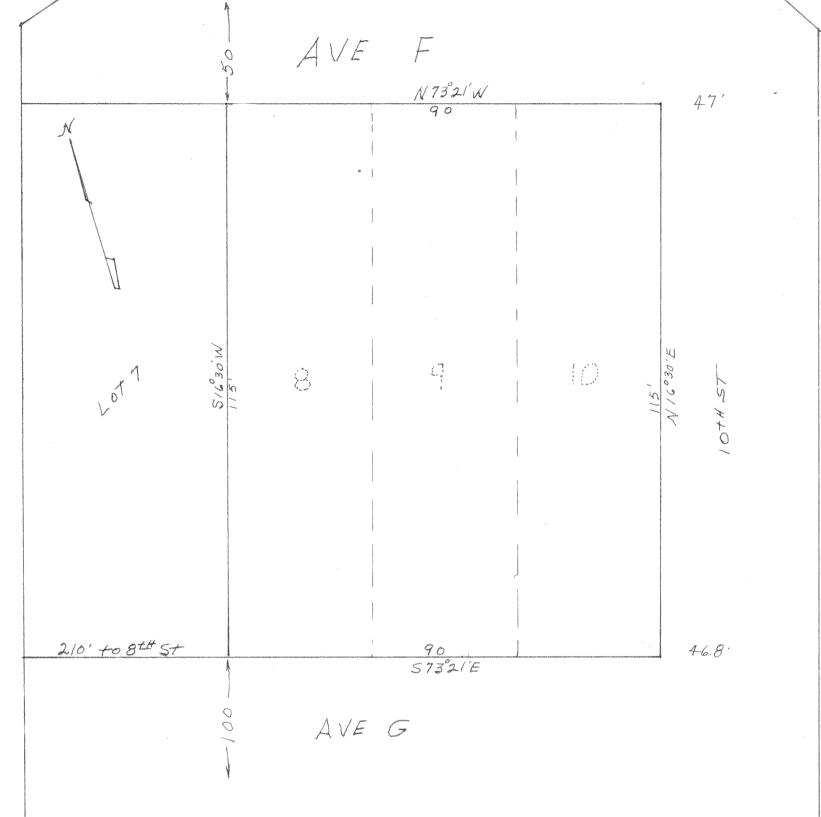
STANDARD SUKVEYING CO P. O. Box 107

KILLEEN, TEXAS

JOB # K- 2657

JUNE 12,1962

DONA HUE ESTATE PARTOFLOTS 8,9\$10 BLOCK 10 ORIG. TOWN OF KILLEEN BELL COUNTY, TEXAS SCALE /'- 20.

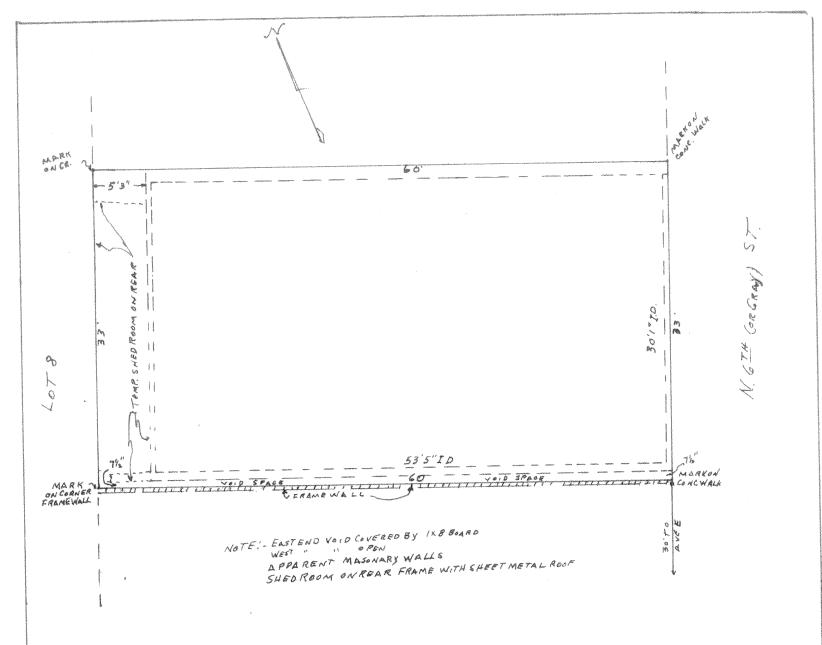


I, GLENN S. LEWIS, A REGISTERED PUBLIC SURVEYOR IN
THE STATE OF TEXAS, DO HEREBY CERTIFY THAT THE
ABOVE PLAT IS A SURVEY MADE ON THE GROUND, AND
IS TRUE AND CORRECT TO THE BEST OF MY BELIEF
AND KNOWLEDGE.

STANDARD SURVEYING CO.
P. Q. Box 107: Phong

KILLEEN, TEXAS

WILLIE LEE HERRING
LOTS 8,9 \$ 10
BLOCK 20
ORIGINAL TOWN
CITY OF KILLEEN
BELL COUNTY, TEXAS
SCALE 1"- 20"



THE STATE OF TEXAS, DO HEREBY CERTIFY THAT THE ABOVE PLAT IS A SURVEY MADE ON THE GROUPS AND IS TRUE AND CORRECT TO THE ONLY THAT THE AND YOUR PLATES. AND KNOWLEDGE GLENN S. LEWIS REGISTERED PUBLIC SURVEYOR #472

STANDARD SUKVEYING CO Phone: P. O. Box 107 -KILLEEN, TEXAS

108 #K-2643

JUNE 4, 1962

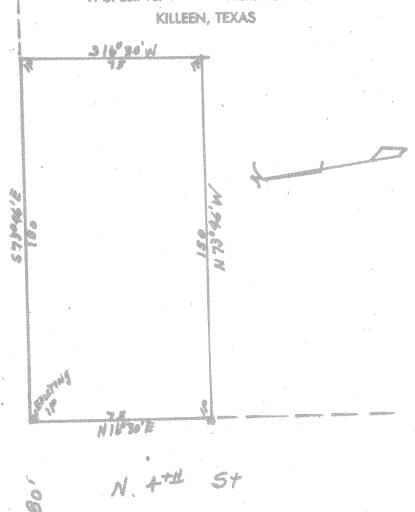
DONA HUE ESTATE PART OF LOTS 9\$10 BLK 14 ORIGINAL TOWN OF KILLEEN BELL COUNTY, TEXAS SCALE 1"-10.

GLENN S. LEWIS
REGISTERED PUBLIC SURVEYOR
SOLE OWNER

STANDARD SURVEYING CO.

• P. O. Box 107

Phone ME 4-4221



I, GLENN S. LEWIS, A REGISTERED PUBLIC SURVEYOR IN
THE STATE OF TEXAS, DO HEREBY CERTIFY THAT THE
ABOVE PLAT IS A SURVEY MADE ON THE GROUND, AND
TRUE AND CORRECT TO THE BEST SE AY FELIEF



TEGISTERED PUBLIC SURVEYOR #472 KILLEEN LODGE *//25

A. F. & A. M.

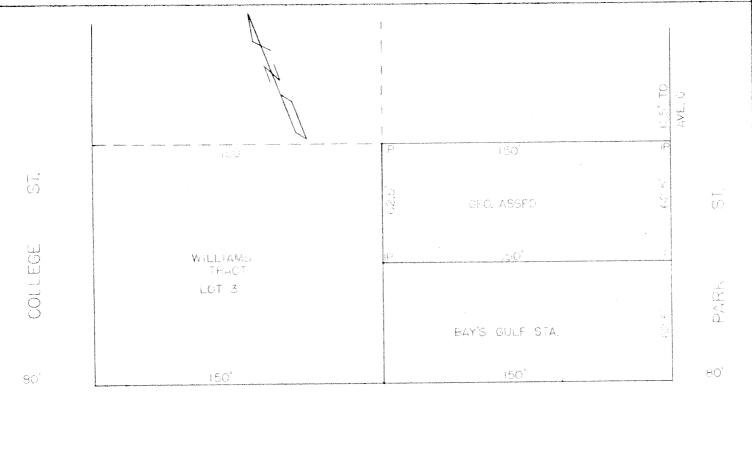
N. 75 of LOT 1

BLOCK 4-3

ORIGITOWN OF KILLEEN

BELL COUNTY TEXAS

SCALE 1' - 40



U.S. HIGHWAY 190

Č

I, M. A.MOSS, A HUGICITERED PORTER TO THE ENGINEER OF THE STATE OF TEXAL. DO CERTOR FRANCE THE ABOVE PLAT WAS MADE FROM A DERVEY OF THE SECT. AND IS CORRECT TO THE BEST OF MY BELVE THE TWO LADGE.

M. a. Miras

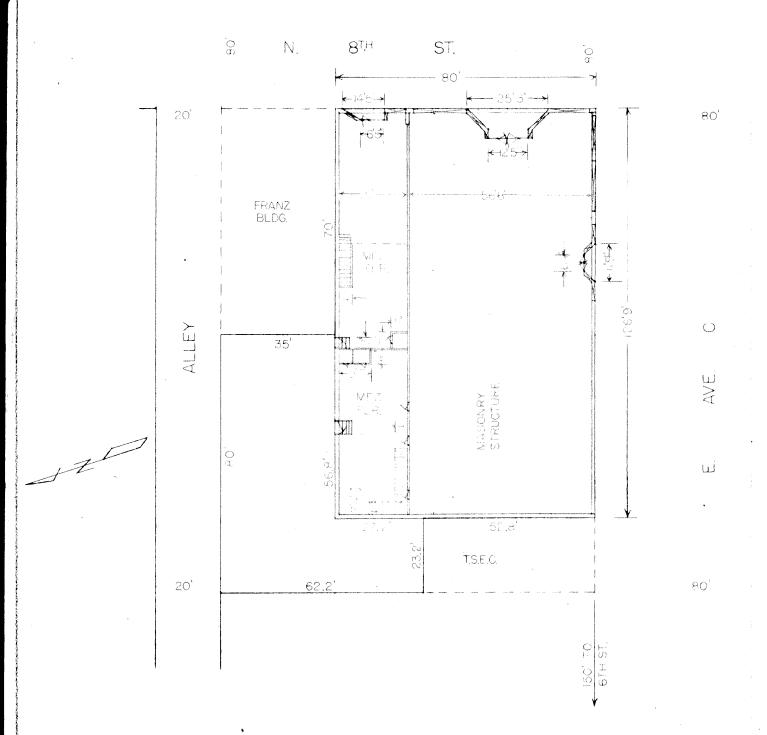
-4 mg



GEO. ASSED

N. HALF OF LOT 4, BLK. 69, ORIG.

TOWN OF KILLEEN, BELL CO., TEXAS



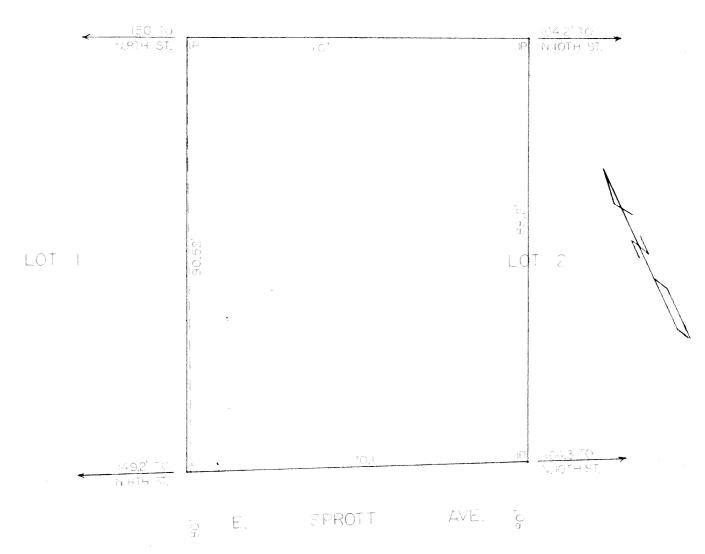
I, M. A. MOSS, A REGISTERED PROFESSION A ENGINEER OF THE STATE OF LEXAS, DO CERTERY HAT BE ARRIVED PLAT WAS MADE FROM A SURVEY OF THE SHE, AND IS CORRECT TO THE BEST OF MY EXILED AT MINIMILEDGE.

M. a. Mpose

STANDARD SERVICETO (12.0)
P.O.P. × 107 × 205 SEC SECTION (12.10)
KALLELIN, 1.10 S

ALFRED SCHULZE :
PART OF LOT 4, BLK, 7, ORIG.
TOWN OF KILLEEN, BELL CO., TEXAS
SCALE !"= 30'

E. RANCIER AVE.



I, M. A. MOSS, A REGISTENCH PROFESSIONAL ENGINEER OF THE STATE OF TEMAS DO COLOR OF THE CITE. AND IS CORRECT TO THE ELECTRON OF THE CITE. AND IS

M. a. Mars

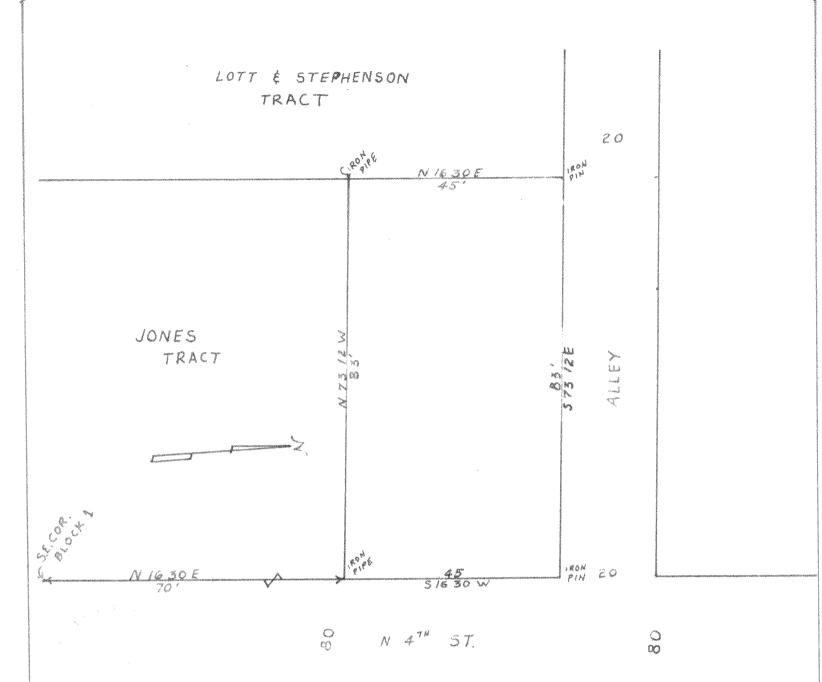
ELLIS HICKS

W. 70' OF, LOT 2, BLA, BL, ORIG.

TOWN OF KILLEEN, BELL CO., TEXAS

WE REPT 15, 1915

STALET 17 20



I, GLENN S. LEWIS, A REGISTERED PUBLIC SURVEYOR IN THE STATE OF TEXAS, DO HEREBY CERTIFY THAT THE ABOVE PLAT IS A SURVEY MADE ON THE GROUND, AND IS TRUE AND CORRECT TO THE BEST OF MY BELIEF AND KNOWLEDGE.

P. O. BOX 107 - Phone NAB-229/ KILLEEN, TEXAS MISS ETHEL BISHOP

E
MRS. EXA DAVIS
E. 83' OF THE N. 45'
LOT 4 BLK. 1
ORIG. TOWN OF KILLEEN
BELL COUNTY, TEXAS

SCALE I"- 20'
JUNE 3, 1960

and the second s No. 3 ,00/ S37VD 20VTE2

AX OFFICE