


W. SPROTT AVE.



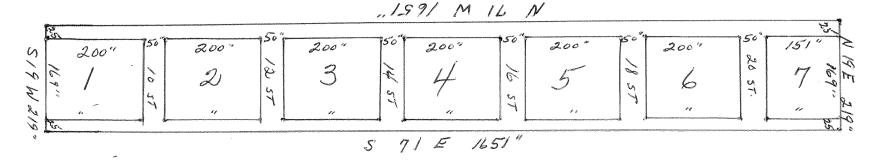
I.M.A.MOSSA RUGISTEPED PROFILE DOTAL ENGINEER OF THE STATE OF TEXAL, DO GETUROL IN ALL VAL ABOVE PLAT WAS MADE FROM A SURVIVIOUR OF THE COURSEON.

M. a. Mora

P. O. Bar 107 . In the Early Park 2015. Killelin, Jenas ALBERT SHULZE
LOT I, BLK. 32, ORIG.
TOWN OF KILLEEN, BELL CO., TEXAS
SCALE I": 40"

230

"Exhibit a"

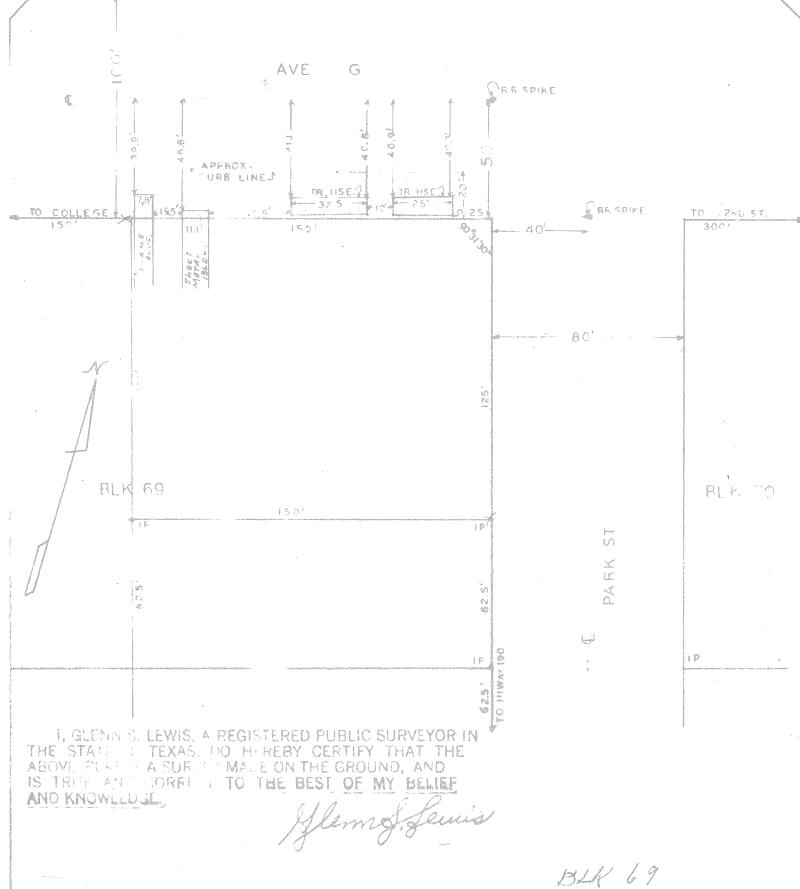


THE STATE OF TEXAS

COUNTY OF BELL

I

I, R. M. Cole of the County of Bell and State of Texas, hereby certify that the foregoing plat hereto attached and marked "Exhibit A" is a true and correct plat or subdivision of that certain 8 1/3 acres of land out of the H. C. McClung 640 acre survey in Bell County, Texas, being a portion of the James M. Harbour estate, and designated, distingusihed and described in the division of said James M. Harbour estate as Strip No. 6 drawn and set apart to Joseph Harbour and fully described by metes and bounds in the report of commissioner of partition in said estate as recorded in Book L page 555 Civil Minutes of the District Court and the same 8 1/3 acres conveyed to me by Joseph Harbour and wife by deed recorded in Vol. 139 page 402 Deed Records of Bell County, Texas, that the sale of all said lots or strips heretofore made by me was made with reference to the hereto attached plat and all sales hereafter to be made by me will be made with reference to said plat; and I have and hereby dedicate to the



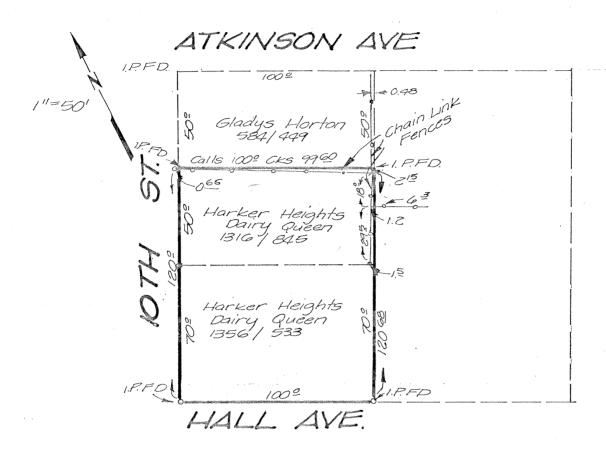
STANDARD SURVEYING CO.

138 Topeka Blvd. Phone LE 4-0373 SAN ANTONIO, TEXAS

SCALE I'-131920 10:19-5

LOCATION OF AVE. G & PARK ST. WITH ENCROACHMENTS.

CITY OF KILLEEN BELL CO. TEXAS



STATE OF TEXAS

KNOW ALL MEN BY THESE PRESENTS, that I, Roy L. Dunlap, Registered Professional Engineer, do hereby certify that I did cause to be surveyed on the ground the above described tract of land and to the best of my knowledge and belief the said description is true and correct.

IN WITNESS THEREOF, my hand and seal, this the 24th day of January, A.D., 1978.

Roy L. Dunlap, P.E.

FIELD NOTES

ALL THAT CERTAIN TRACT OR PARCEL OF LAND OUT OF THE J. R. SMITH SURVEY, ABSTRACT NO. 797, SITUATED IN BELL COUNTY, TEXAS, WITHIN THE CITY OF KILLEN, KNOWN AS LOTS 10 AND 11 OF BLOCK 2, R. M. COLE ADDITION (NO PLAT FOUND OF RECORD), AND DESCRIBED BY METES AND BOUNDS AS FOLLOWS:

BEGINNING at an iron pipe found for the Northwest corner of said Lot 10 on the South side of a 15 foot alley;

THENCE: South 72° 33' 00" East 100 feet to an iron pipe found for the Northeast corner of Lot 10, same being the Northwest corner of Lot II, continue same course and count, in all, 190 feet to an iron pin set for the Northeast corner of this tract in the East line of North 12th Street;

THENCE: South 17° 52'00" West 181.78 feet to an iron pin set for the Southeast corner of this tract at the intersection of said East line and the North line of Rancier Avenue (E. M. Hwy 439);

THENCE: North 71° 43' 25" West 90 feet to an "X" found in concrete for the Southwest corner of Lot II, same being the Southeast corner of Lot 10, continue same course and count, in all, 190 feet to an "x" found for the Southwest corner of Lot 10 and this tract;

THENCE: North 17° 52' 00" East 179.04 feet to the place of beginning and containing 34,277.91 square feet of land.

THE STATE OF TEXAS 1

♦ KNOW ALL MEN BY THESE PRESENTS: COUNTY OF BELL

THAT I, H. L. BURLESON, REGISTERED PUBLIC SURVEYOR No. 112 IN AND FOR THE STATE OF TEXAS, HEREBY CERTIFY TO THE BURGER KING CORPORATION, 5440 HARVEST HILL ROAD, SUITE 100, DALLAS, TEXAS 75230, THAT THIS PLAT HAS BEEN COMPILED FROM A SURVEY MADE ON THE GROUND APRIL 26-27, 1979. THIS IS A TRUE AND CORRECT REPRESTATION OF SAME AND COMPLIES WITH THE REQUIREMENTS PROVIDED BY BURGER KING TO THE BEST OF MY KNOWLEDGE AND JUDGEMENT. MY INVESTIGATION SHOWS THAT B. D. BLACK-WELL OWNS LOT 10 AND THAT LOT II IS A PART OF ROY HEGINBOTHAM'S ESTATE.

WITNESS MY HAND AND SEAL OF OFFICE, THIS THE 7th DAY OF MAY, A. D. 1979.



H. L. BURLESON PRIMARY BENCH MARK

— Description of Individual Tracts

LOT 10

BEGINNING at an iron pipe found for the NW corner of Lot 10 on the S. side of a 15 ft. alley;

S 72° 33′ E 100 ft. to an iron pipe found THENCE: for the NE corner of Lot 10, same being the NW corner of Lot II;

THENCE: S 17° 52' W 180.48 ft. to an "X" found in concrete for the SE corner of this tract in

THENCE: N 71° 43' 25" W .100 ft. to an "X" found for the SW corner of this tracts

THENCE: N 17°52' E 179,04 ft, to the p.o.b.

and containing 17,976.55 sq.ft.

LOT

A-24 (859.91) RR Spiked

BEGINNING at an iron pipe found for the NE corner of LOT 10, same being the NW corner of Lot II on the S. side of a 15ft. olley;

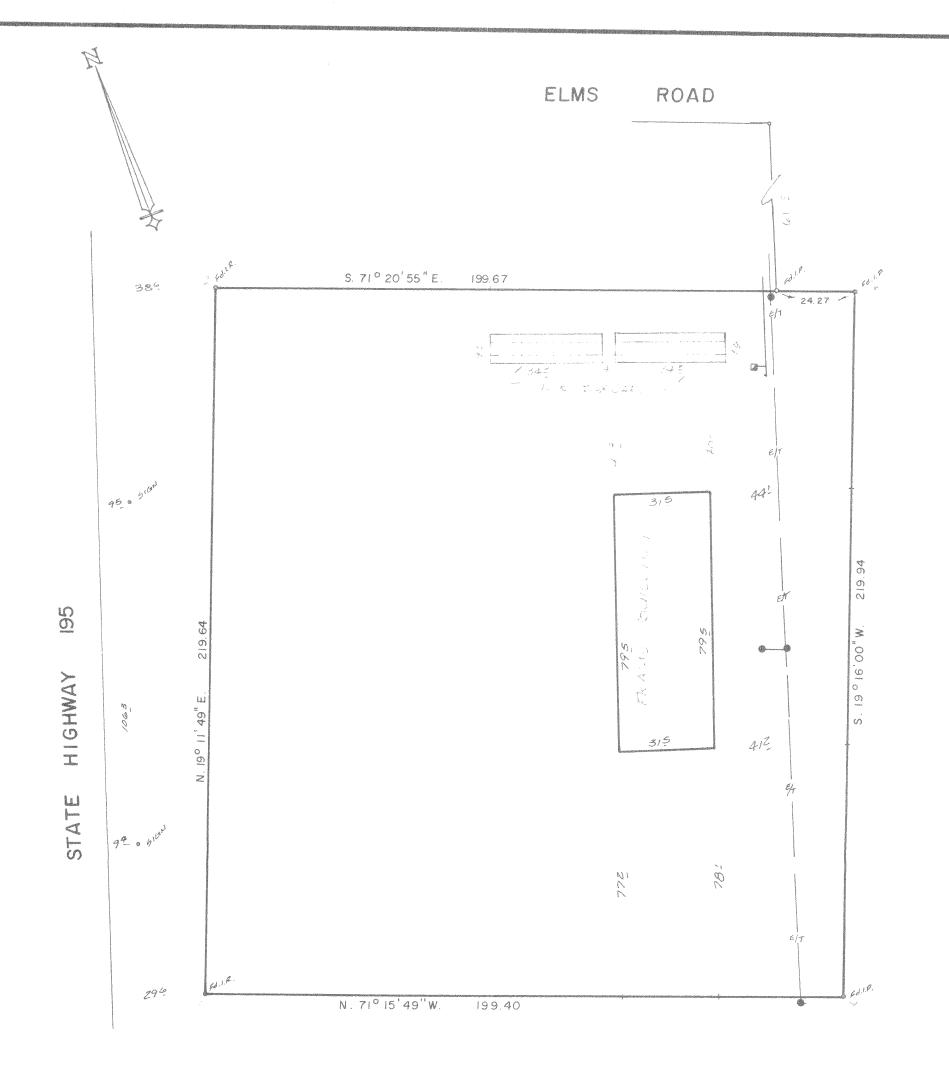
S 72° 33' E 90 ft to an iron pin set for the THENCE. NE corner of this tract in the W. side of N. 121h ST.;

THENCE: S 17° 52' W 181.78 ft., with said W. line, to an iron pin set for the SE corner of this tract in the N. line of Rancier Ave.;

THENCE: N 71° 43' 25" W 30 ft. to an "X" found in 77 concrete for the SE corner of Lot 1/0, same / being the SW corner of this;

THENCE N 17° 52' E' 180.48 ft. to the p.o.b. and containing 16,301.36 sq. ft.

S 72° 33' 00"E 2/13 572° 33'E 100' S72°33'E 90' - AC BLOCK MAPS UPDATED 11-16-79 SHORT F PI COMM. SISH USED CAR LOTE CONC. BLOCK COMMERCIAL BLI WASHERTERIA GRAVE: FARK NG LOT TAX MAP No. 700-2 15 9 TAX MAPINO. 70C-9 TAX MAP No 700-8 BLDG. RES. TYPE TONC. BLCK \geq 413 ng COMM. BLDG ____ C 0 (CAFF: \bigcirc : 30.1 GRAVEL ASPHALT PARKING LOT PARKING QQ % ہ لیا۔ \sum_{α} 20.8 505 CONC. DRIVE HAY N 71°43' 25" W 100 N71243 25"W GHE & BUFFER RANCIER AVENUE



Jace Whitele

1.007 ACRES PART OF THE A. WEBB SURVEY ABSTRACT NO. 857

KILLEEN. BELL COUNTY, TEXAS

HELL & ASSOCIATES, ENGINEERING & SURVEYING

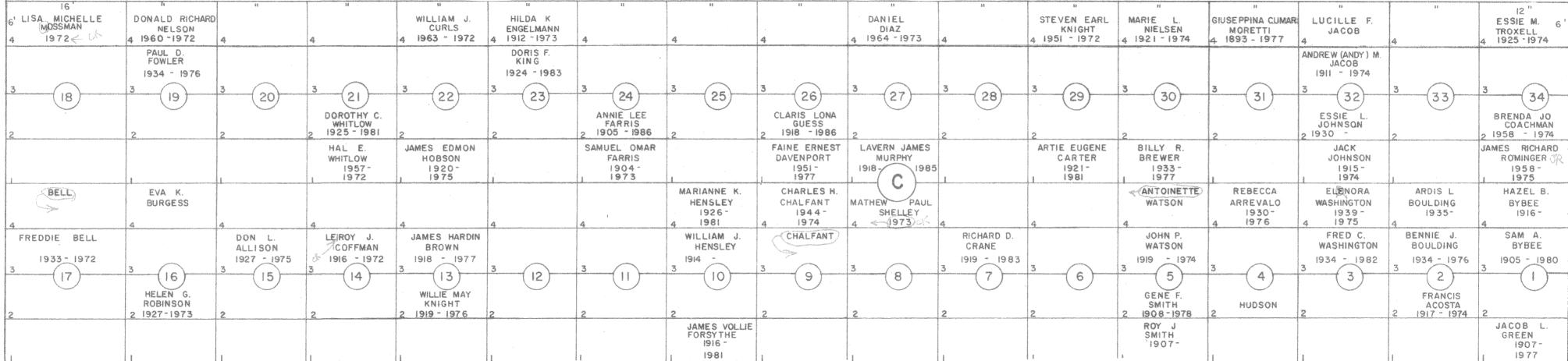
Temple

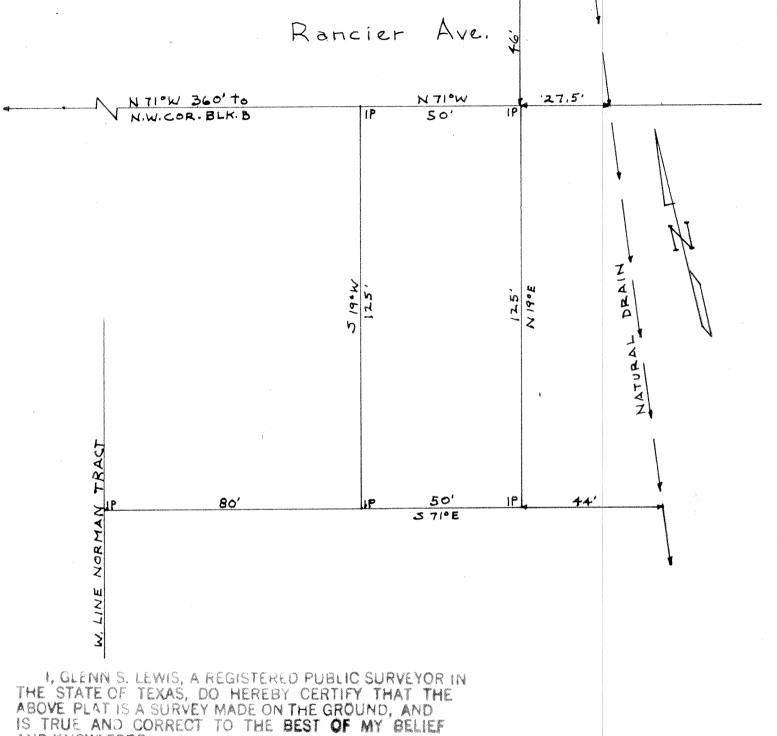
NG.

DEVELOPER:

Killeen

DATE: AUG. 90 SCALE: DRAWN BY: REF. NO. 595/77 DWG. NO. 4284-B





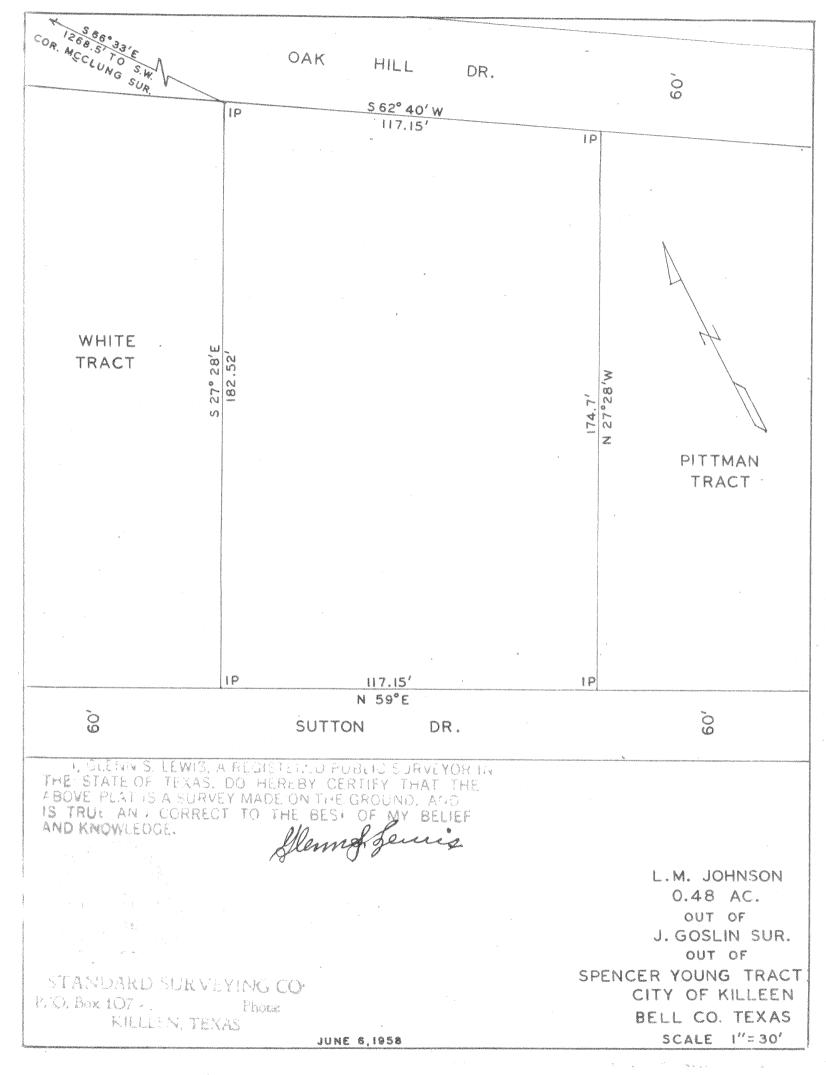
AND KNOWLEDGE

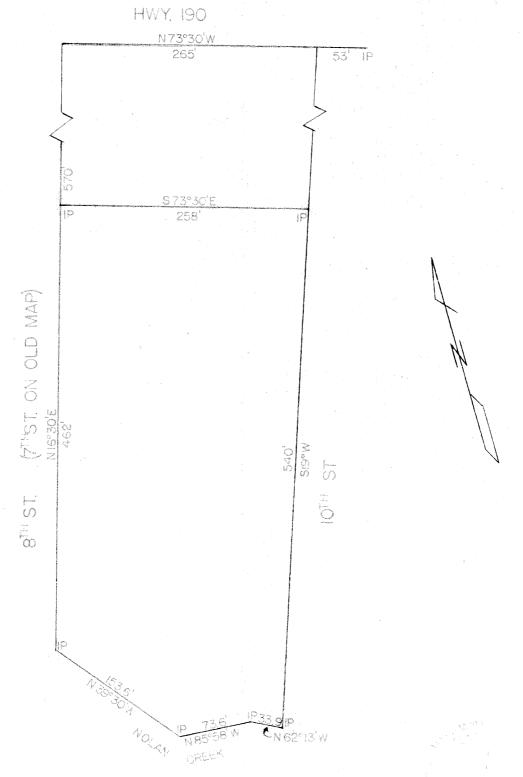
STANDARD SURVEYING CO Phone ME 4-4036 P. O. Box 107 . KILLEEN, TEXAS

B.A. & D.M. NORMAN DR. WA ROACH Lot 6 BIK. B Spofford Add. outof W. 1 A. Thompson Sur. city of Killean Bell Co. Texas Scale 1"= 30'

May 28, 1959

6'	1901 - LYKINS 1901 - WILLIAM H. 12'	ROBERT E. KRAEFT 1896- 1985	JAMES BENJAMIN 1926 - 1974	4	RENEE" MARIE DUNN 1954 - 1976	4	CHARLES R. MACK 1970- 4 1974	THELMA G. WYATT 1914 -	JOHN R. BUNCH 1955- 4 1974		KENNETH O. WARREN 1937 - 4 1986	4	4	NAKAKO BABB 1923-	4	12'
3 18	3 (19)	URSULA K. WYATT 1922 - 1976 3 20 JOHN T. WYATT	3 21 ETHYL L. LORNSON 2 1916 - 1985	3 (22)	3 23	3 24	3 (25)	ORVISS J. WYATT 1910 - 1975 3 26	MINNIE I BUNCH 1923 - 1979 3 27 JOHN L. BUNCH 2 1925 -	3 28 ADELE L. GOODE 2 1923 - 1976	YSMAEL A. TERSERO 1934 - 1975 3 29 LILLIAN A. JOHNSTONE	3 VELMA M. ISGITT 2 1905 - 1976	JAMES E. BABB 31950 - 1980 31	WILLIAM D. BABB 1926-3 3 32 CLARA L. GRASHAM 2 1923 **	3 TED L. HARRINGTON 2 1917 - 1975	3 (34)
RUTH H. NELSON 1901- 1 1974		EVELYN WALL 1903- 1 1978	CLARENCE E. LORNSON 1910 - 1 1983 EDITH E. CHLADA 1927 - 1974	-	4	4	MICHAEL FE STATON 1974- 1 1976	IRA O. ASHWORTH 1926 - 1 1986 MAHON U. NEELEY 1909 - 1977	BUNCH D	GOODE CRAIG S. MARTIN 1954 - 1975	THOMAS A JOHNSTONE 1913 - 1 1974	WARREN ISGITT 1912-	CEBERN L. SMASHEY 1921 - 1 1974	VIRGIL L. GRASHAM 1920- 1 1975 TOSHIKO STEWART 1930-	ESTER M. HAMILTON 1906- 1 1984 CLYDE W. HAMILTON 1901- 1978	
3 17	3 (16)	KAROLINA HERTEL 1900 - 1979 3 15 KAROLINA M WRIGHT 2 1926 -	3 (14)	3 (13) AUSTIN ELWOOD COOK 2 1911 - 1975		3 11	3 (10)	3 9	R. E. CALEY, SR. 1915 - 1977 3	MARTIN 1934 - 3 7 EMERY E. MARTIN 2 1930 -1978	3 6	MAMIE JOANNA WOOLEY 1974 3 5 ALBERT LEE BALDWIN 2 1962 - CK	3	V.C. STEWART 1931 - 1977 3 3	3 2	MARY FRANKLIN 2 1931-
EARNEST (POPS) F. HAMIL 1917- I 1974		TED H. WRIGHT 1913- 1 1983		WILLARD SCOTT 1927 - 1 1976	ARTHUR J. LANCASTER 1913 - 1 1985	FRANK L. HARMON 1897- 1 1975		JOHN E. PICKELSIMER 1923- L 1976				EMMA JOYCE BALDWIN 1963-		CURTIS YARBOROUGH OF 1931 - 1 1972		BILLY J. FRANKLIN 1931- 1972





I, M. A. MOSS, A REGISTERED PROFESSIONAL ENGINEER OF THE STATE OF TEXAS, DO CERTIFY THAT THE ABOVE. PLAT WAS MADE FROM A SURVEY OF THE SITE, AND IS CORRECT TO THE BEST OF MY BELIEF AND KNOWLEDGE.

M.a. Mosse.

STANDARD SURVEYING CO.
504 AVE. J PHONE 2101
KILLEEN, TEXAS

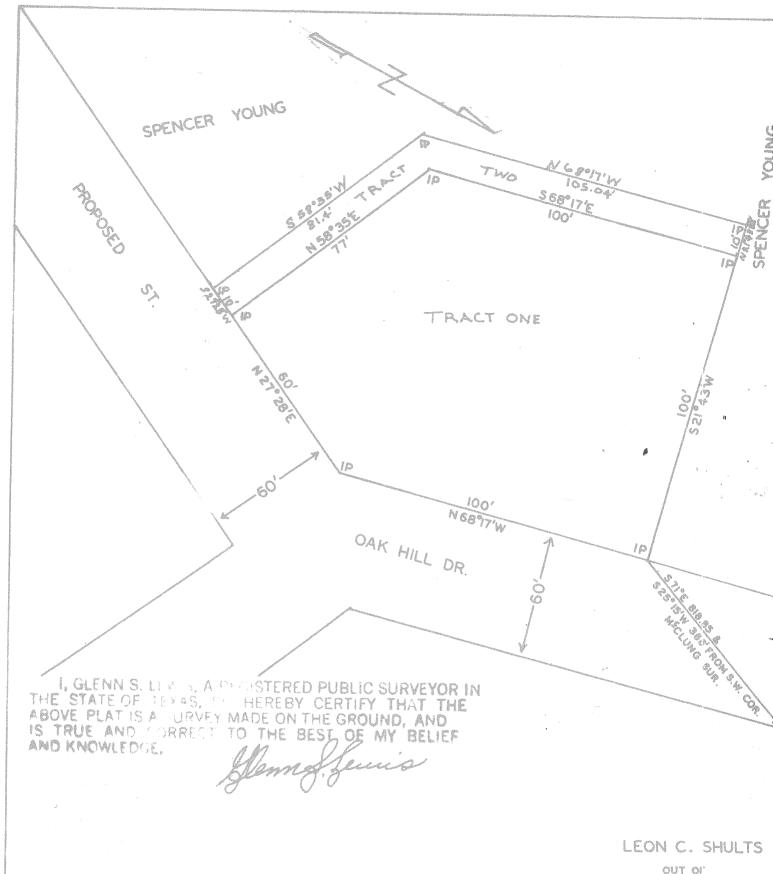
EMMETT FARMER

S. PART OF OUT LOT 145,

2.98 AC MORE OR LESS, ORIG.

TOWN OF KILLEEN, BELL. CO., TEXAS

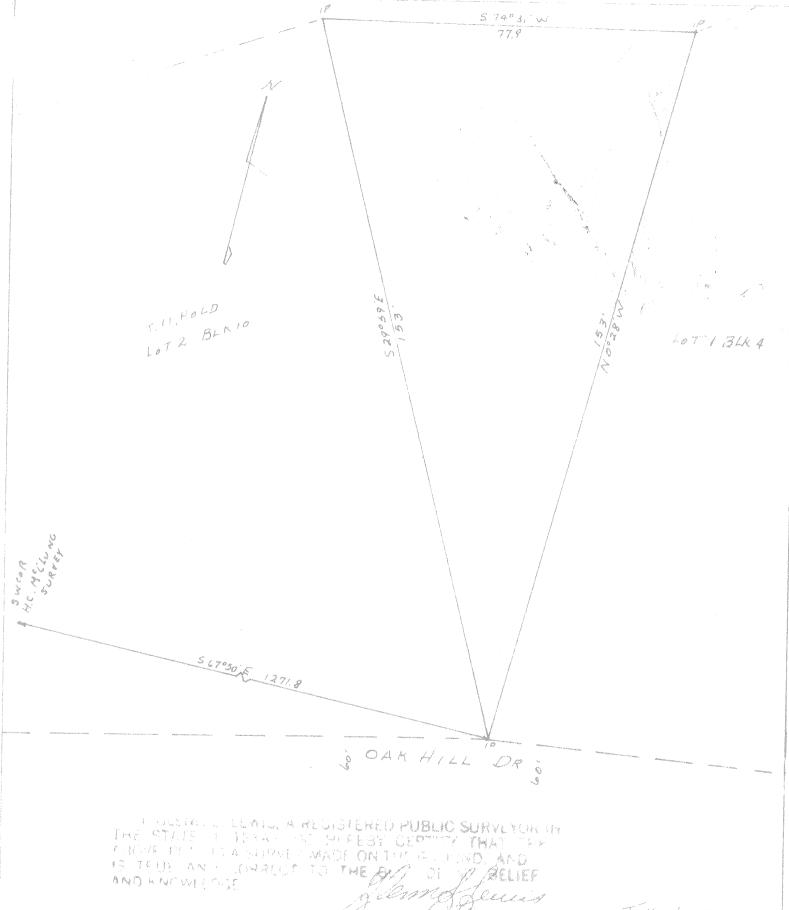
SCALE 1"= 100"



STANDARD SURVEYING CO-E. Q. Box 107: Phone KILLEEN, TEXAS

TRACT 2- FEB. 10, 1959 REVISED JULY 2,1958 SPENCER YOUNG TRAC
OUT OF

J. GOSLIN SURVEY
CITY OF KILLEEN
BELL CO. TEXAS
SCALE I''= 30'



CONDANCE OF WAS AS

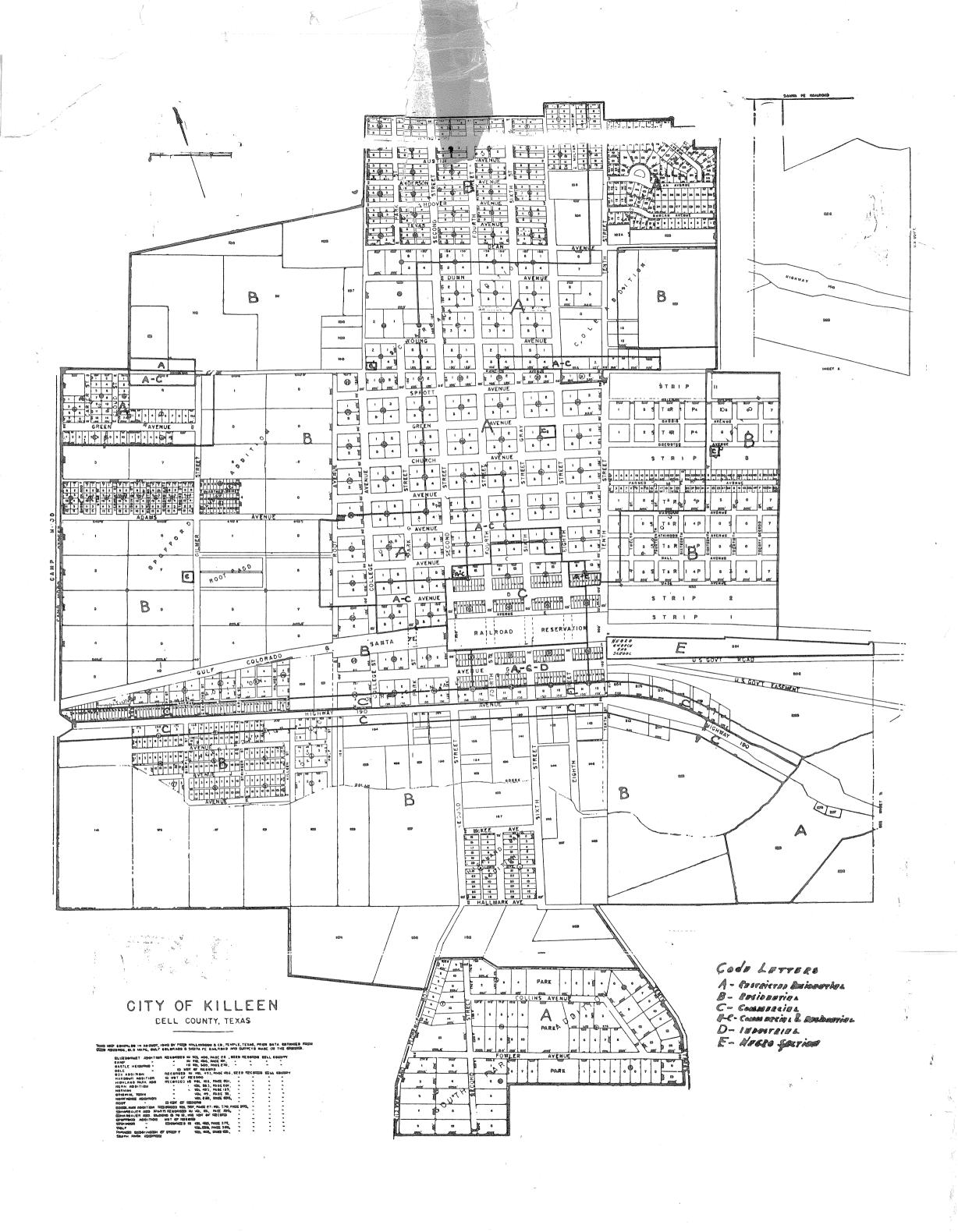
22 D. P. K. 28 3 2

SUNE 12 CONTRACTOR

THE SUPPLIE

WAR EAST

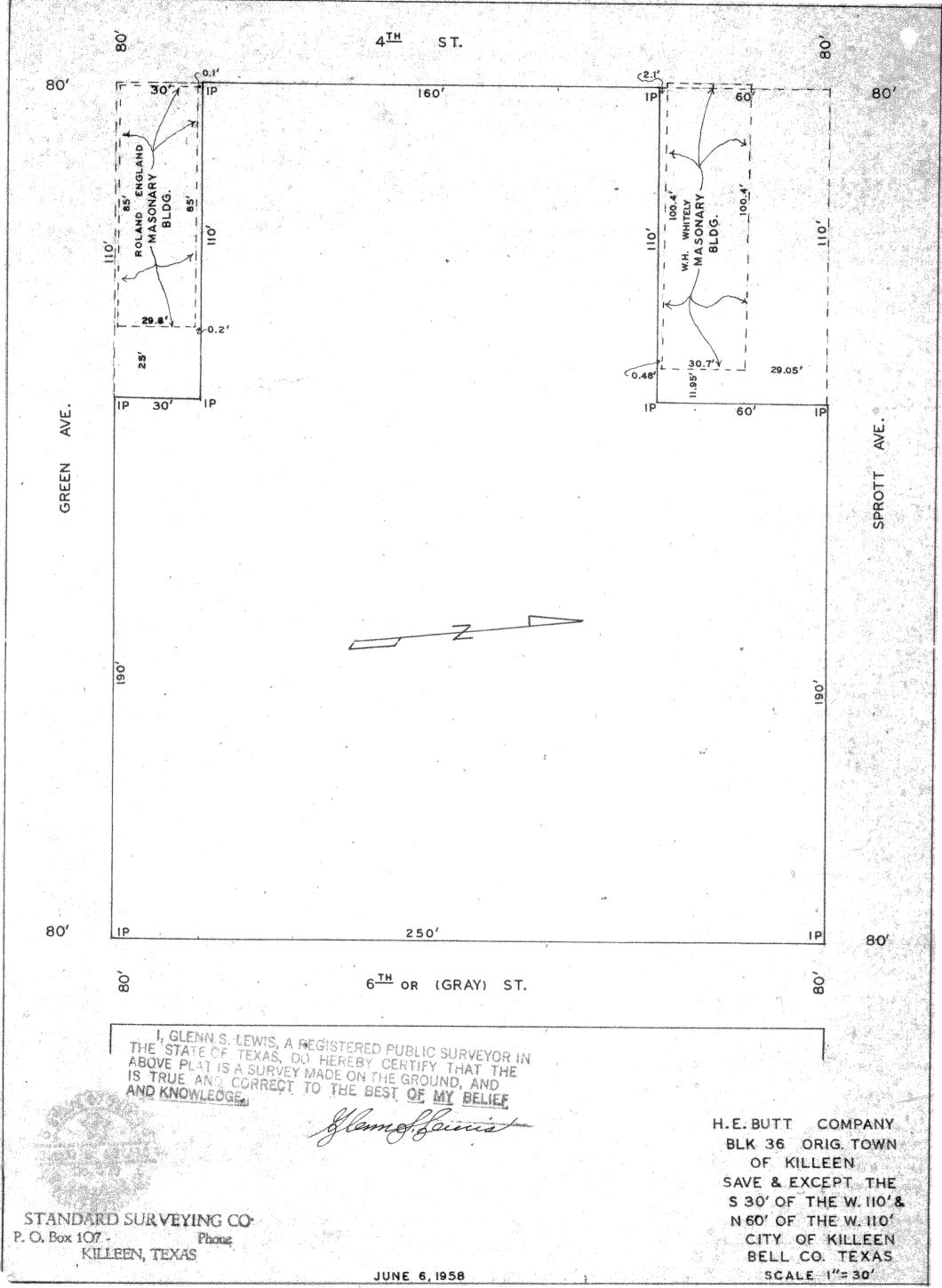
T.H. HOLD
FROM
SPENCER YOUNG ESTATE
0.13 AC MOREOPLESS
H.C. Mª CLUMG SURVEY
C. TY OF KILLER
BELL COUNTY TEXAS

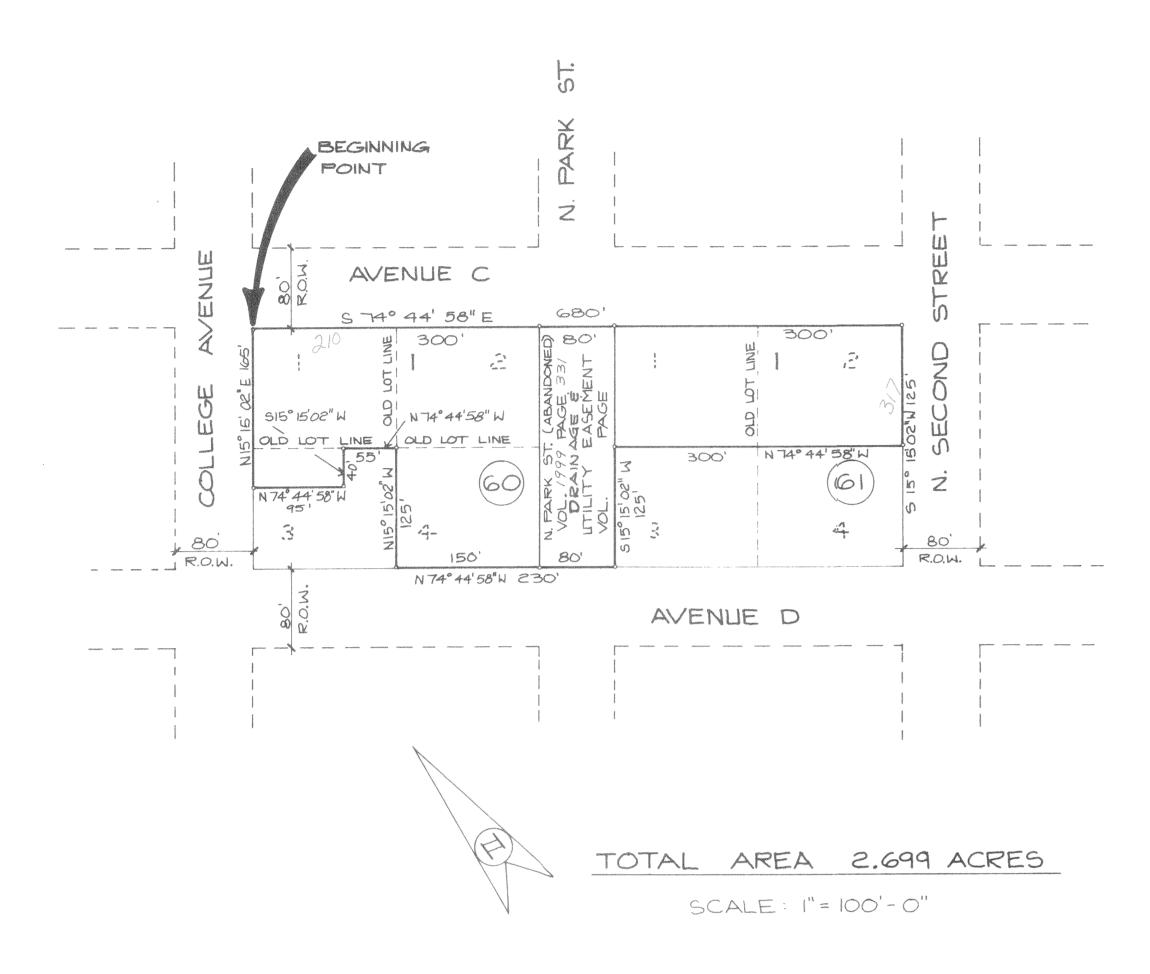


Elso of my official 3 of at ren of

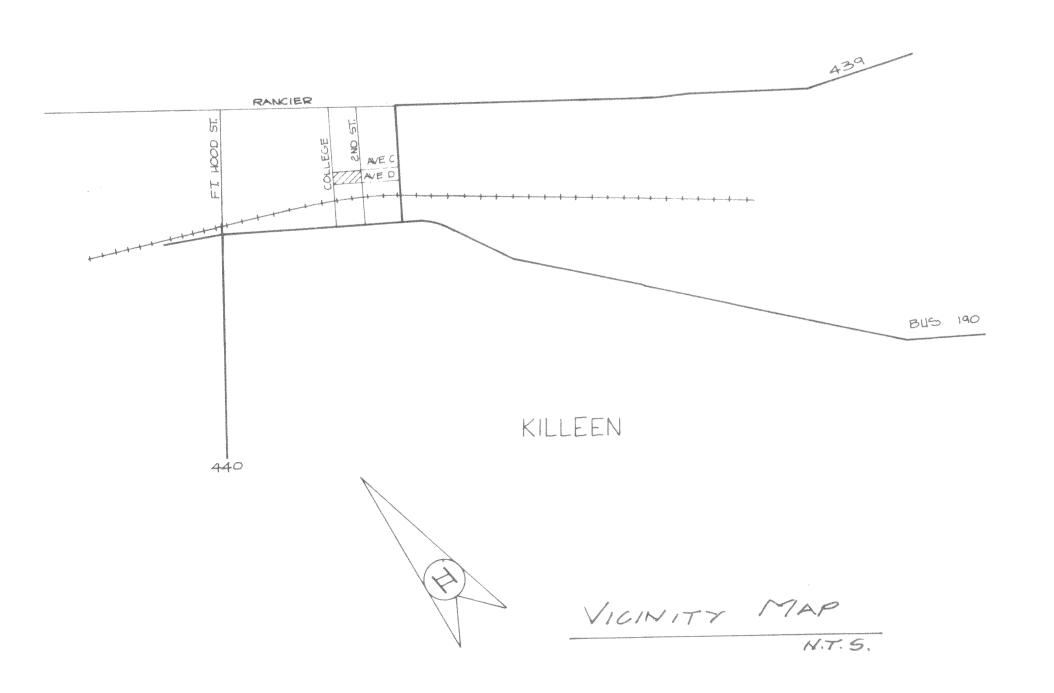








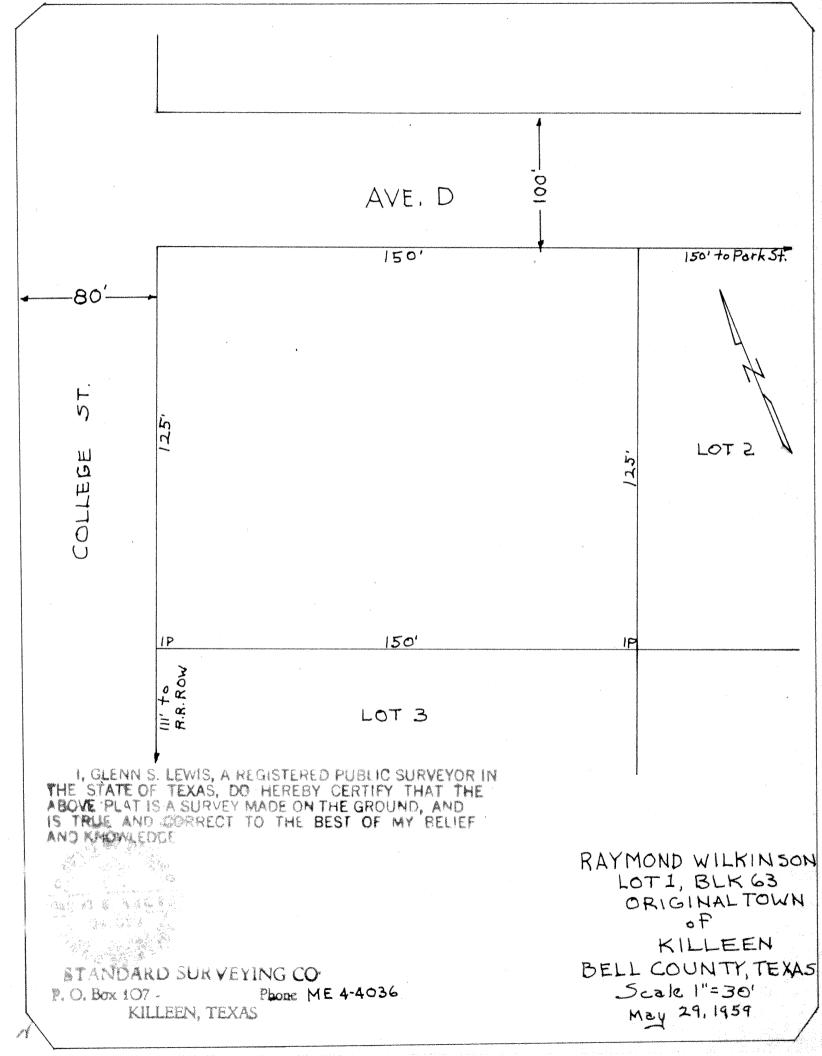
FORT HOOD

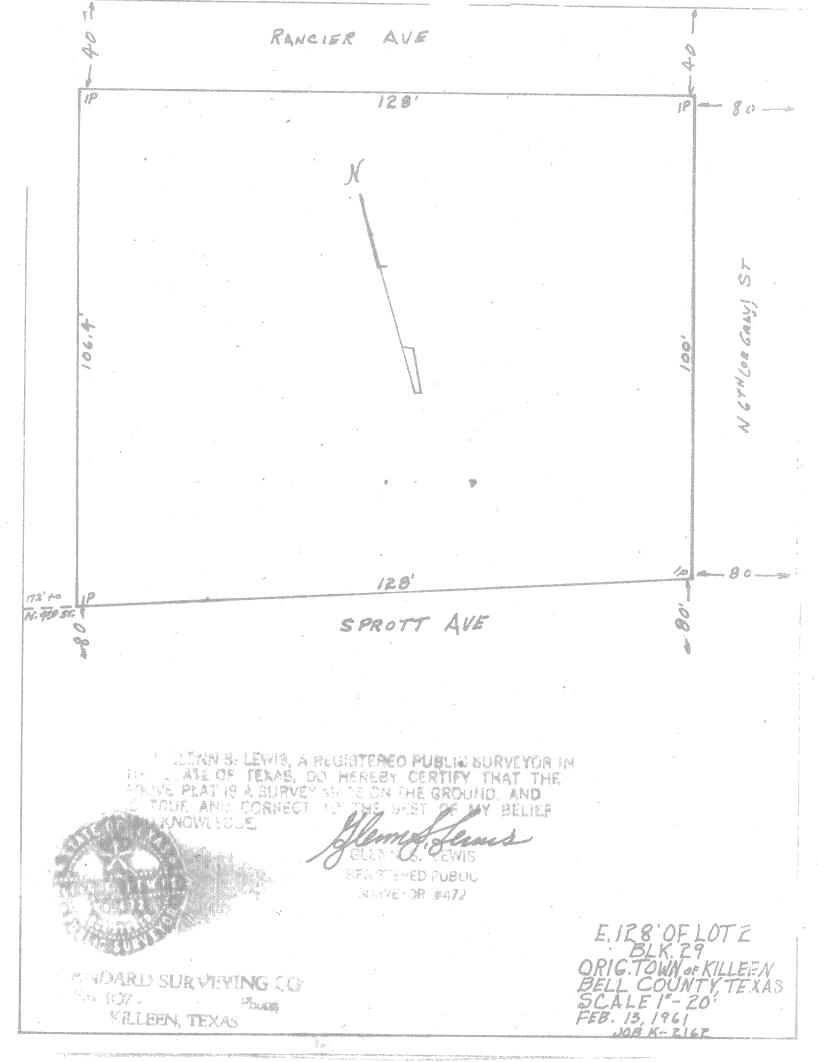


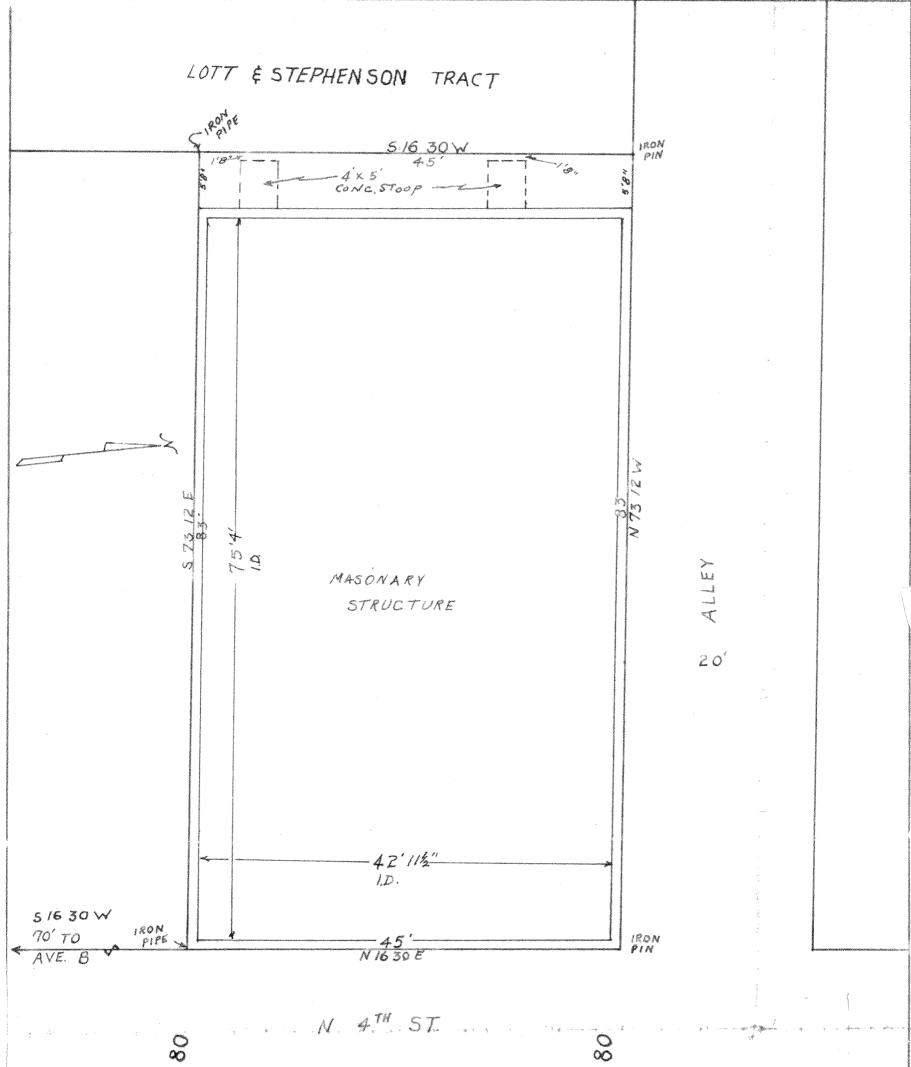
KNOW ALL MEN BY THESE PRESENTS, that Texas Power & Light Company, whose address is P. O. Box 660268, Dallas, Texas, 75266, being the sole owner of that certain 2.699 acre tract out of the Original Town of Killeen, Bell County, Texas, which is more fully described as a replat of Lots 1, 2, 4 and Part of 3 Block 60 and Lots 1 and 2 Block 61 of Original Town, to the City of Killeen, Bell County, Texas, as shown on the plat hereof, attached hereto, and made a part herein, and approved by the City Council of the City of Killeen, Bell County, Texas and Texas Power & Light Company, does hereby adopt said replat of Lots 1,2,4 and Part of 3 Block Go and Lots land 2 Block Gl of Original Town, to the City of Killeen, Bell County, Texas, for the purpose of conducting day to day business. The utility easement shown on said plat are dedicated to the City of Killeen for the installation and maintenance of any and all public utilities which the City may install or permit to be installed and maintained. WITNESS THE EXECUTION this ____ day of _____, 198 ____, A.D. TEXAS POWER & LIGHT COMPANY VICE-PRESIDENT - ENGINEERING BEFORE ME, the undersigned, a Notary Public in and for said County and State, on this day , known to me to be the person whose name & subscribed to the foregoing instrument and acknowledged to me that the same was the act of said Texas Power and Light Company, and that they executed the same for the purpose and consideration therein expressed. GIVEN UNDER my hand and seal, this the # day of ______, 1984, A.D. My commission expires: 09-26-87 APPROVED THIS day of of the City of Killeen, Bell County, Texas. CHAIRMAN, PLANNING COMMISSION APPROVED THIS _____ day of ___, 198___, by the City Council of the City of Killeen, Bell County, Texas. FILED FOR RECORD this // day of OCTOBER , 1984, A.D., Bell County, Texas, in Cabinet A , Slide 362-0, Plat Records of Bell County, Texas. KNOW ALL MEN BY THESE PRESENTS: That I, Huey P. Cox, Registered Public Surveyor, do hereby certify that I, did prepare this plat from an actual and accurate survey of the land, that the corner monuments shown thereon were properly placed under my personal supervision in accordance with the subdivision regulations of the City of Killeen, Bell County, Texas, and this Subdivision is within the City Limits of Killeen.

FINAL PLAT

2 LOTS 2.699 ACRES REPLAT OF LI, 2, 4 AND PART OF 3.BGO AND LI AND 2 BGI OF ORIGINAL TOWN







THERE ARE NO ENCROACHMENTS ON THIS LOT & THE

I, GLENN S. LEWIS, A REGISTERED PUBLIC SURVEYOR IN THE STATE OF TEXAS, DO HEREBY CERTIFY THAT THE ABOVE PLAT IS A SURVEY MADE ON THE GROUND, AND IS TRUE AND CORRECT TO THE BEST OF MY BELIEF AND KNOWLEDGE.

GLENG S. LEWIS
REGISTERED PUBLIC
SURVEYOR #472

STANDARD SURVEYING CO

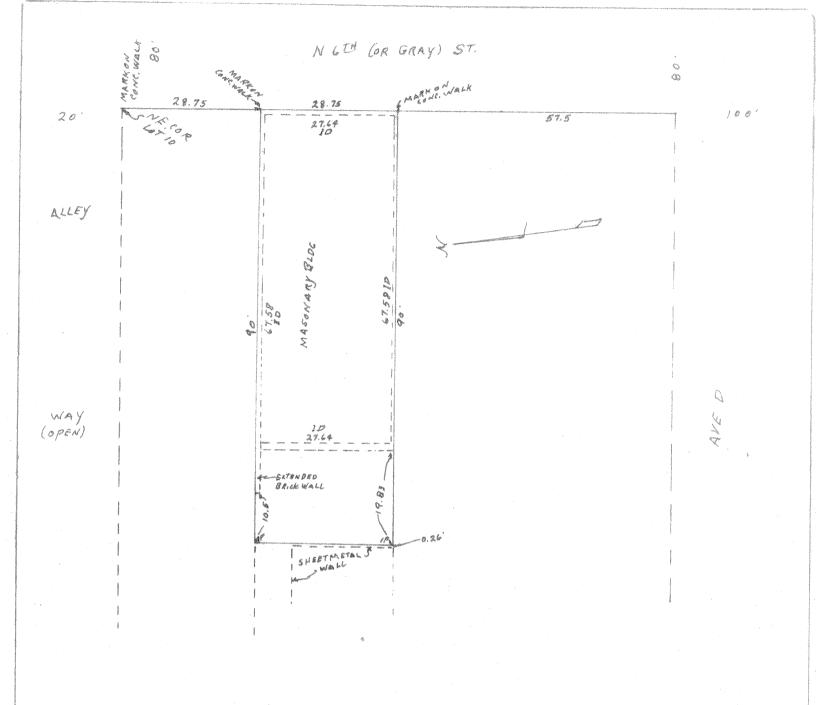
P. O. Box 107 - Phone ME 4-4221

KILLEEN, TEXAS

MISS ETHEL BISHOP

\$
MRS. EXA DAVIS
E. 83' OF THE N. 45'
LOT 4 BLK. 1
ORIG. TOWN OF KILLEEN
BELL COUNTY, TEXAS
SCALE I"-10'
JUNE 3, 1960
BLDG, FINAL MAY 11,1961

JOB K-2056 & K-2220



I, GLENN S. LEWIS, A REGISTERED PUBLIC SURVEYOR IN THE STATE OF TEXAS, DO HEREBY CERTIFY THAT THE ABOVE PLAT IS A SURVEY MADE ON THE GROUND, AND IS TRUE AND CORRECT TO THE BEST OF MY BELIEF AND KNOWLEDGE.

GLENN S. LEWIS
REGISTERED PUBLIC

JUNE 12,1962

SURVEYOR #472

STANDARD SUKVEYING CO-P. O. Box 107 - Phone

KILLEEN, TEXAS

JOB # K- 2657

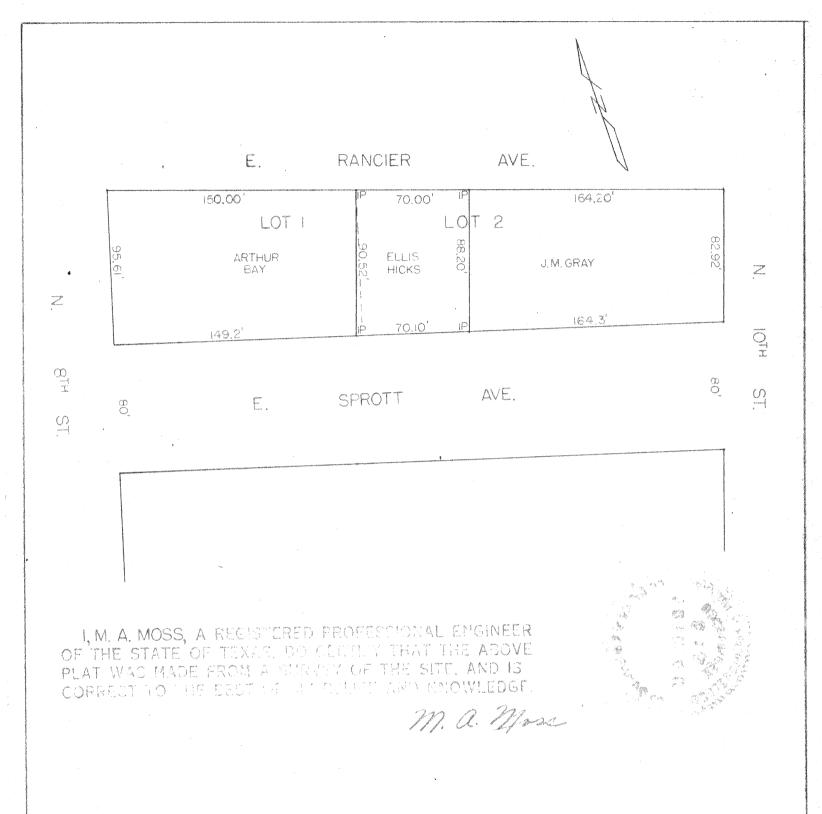
PART OF LOTS 8,9\$10

BLOCK 10

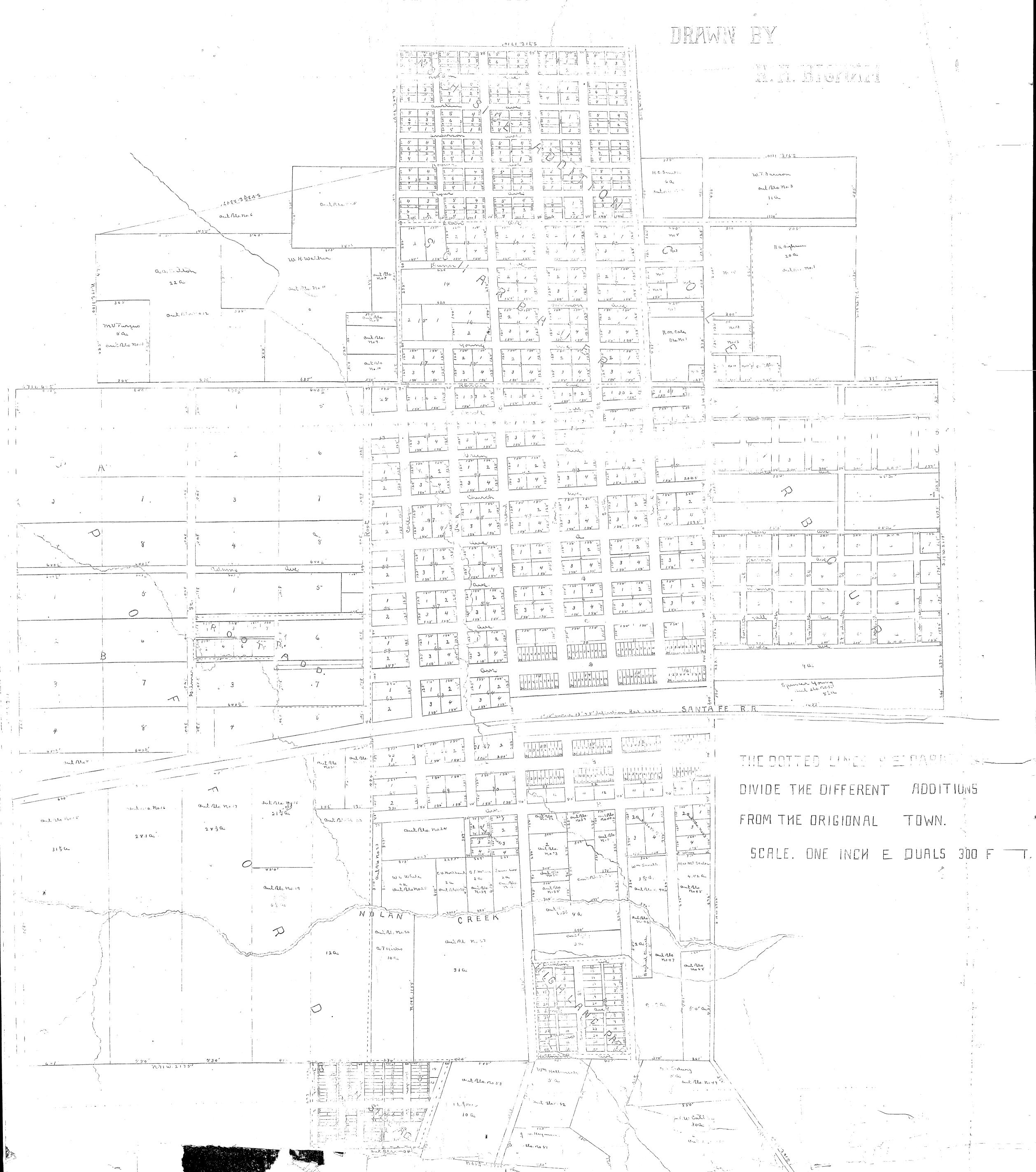
ORIG. TOWN OF KILLEEN

BELL COUNTY, TEXAS

and the second s



STANDARD SURVEYING CO-P. Q. Box 107 - 913 S. College Phone 2101 KILLEEN, TEXAS CORRECTION PLAT
BLK. 31, ORIG.
TOWN OF KILLEEN, BELL CO., TEXAS
DATE SEPT. 15, 1955 SCALE 1"= 60"





STATE OF TEXAS COUNTY OF BELL

IN KNOW ALL MEN BY THESE PRESENTS, that I, Galef. Mitchell, Registered Public Surveyor, do hereby certify that I did cause to be surveyed on the ground part of Lot 1 & Part of Lot 2. Block 39, Original Town of Killeen, Killeen,

Bell County, Texas, and the improvements erected thereon, and to the best of my knowledge and belief there are no encroachments of any nature whatsoever, other than as shown hereon, and a stake was placed at each corner. I further certify that the lacetion of the building on the site is in accordance with the recorded plat with regard to the front set-back, side line clearance, and the rear yard, unless shown otherwise on the above plot plan.

IN WITNESS THEREOF, my hand and seal, this the 27th day of December, A. D., 1979.

Ale E. Mittell Registered Public Surveyor

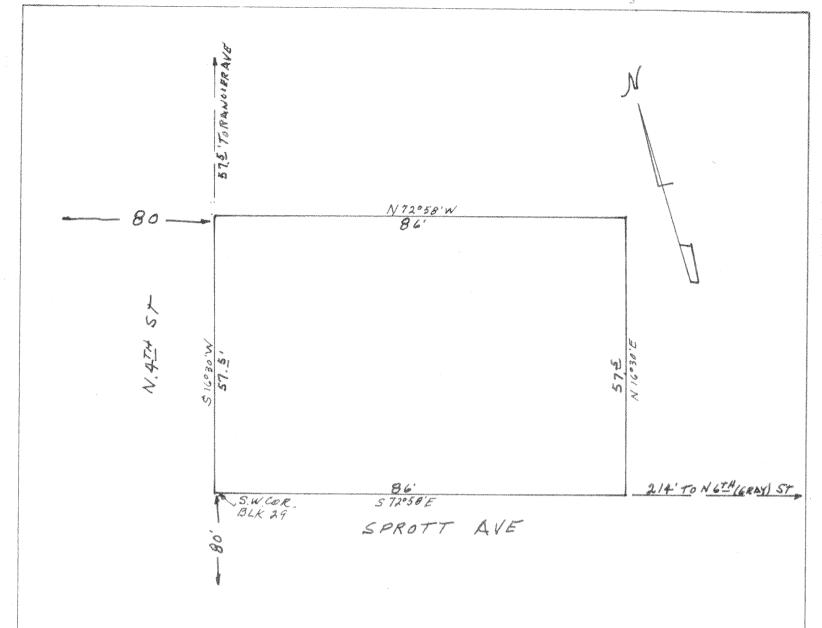
CHURCH ST.



Subdivision of Part of Lot I & Part of Lot 2, Block 39, Original Town of Killeen, Killeen, Bell County, Texas. Recorded in Vol. 176/449, Deed Records Bell County, Texas.

WATWOOD - MITCHELL - MILLER INC. KILLEEN, TX. 1040-C

Dec. 27, 1979 1"=20" F.B. 520/14-76



THE SURVEYOR ON THE SURVEYOR ON THE GROUND, AND UNKNOW FOR A SELECT THE CHARLES OF THE GROUND, AND UNKNOW FOR A SELECT THE GROUND, AND UNKNOW FOR A SELECT THE GROUND, AND THE GROUND FOR A SELECT THE

GLENN SELEWIS
HEGISTERED PUBLIC
HERVEYOR #472

DONAHUE ESTATE

S.57.5'OF THE W. 86'

LOT 1, BLOCK 29

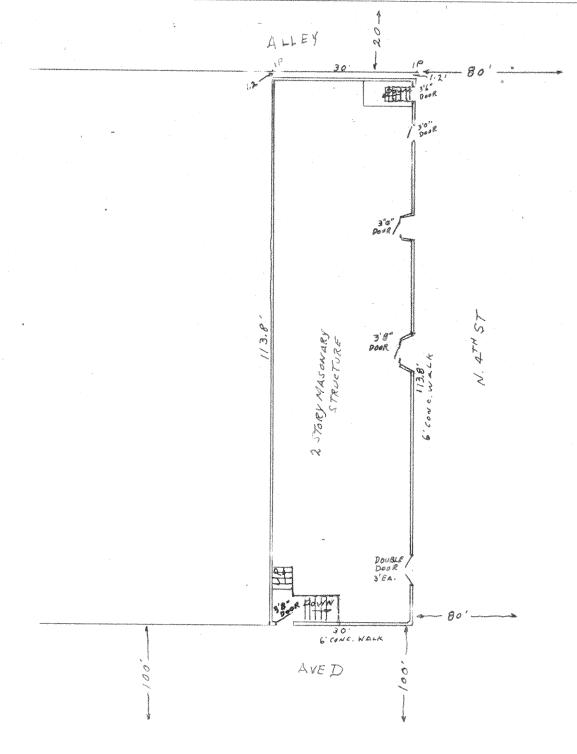
ORIG.TOWN OF KILLEEN

BELL COUNTY, TEXAS

SCALE 1"-20'

FEB. 13, 1961 SOB K-2162A

STANDARD SUBVETING CUPP U. Box 10% Phone KELLEN, IEVA



I, GLENN S. LEWIS, A REGISTERED PUBLIC SURVEYOR IN THE STATE OF TEXAS, DO HEREBY CERTIFY THAT THE ABOVE PLAT IS A SURVEY MADE ON THE GROUND, AND IS TRUE AND CORRECT TO THE BEST OF MY PELIEF AND KNOWLEDGE.

> GLENN S' LEWIS REGISTERED PUBLIC SURVEYOR #472

STANDARD SURVEYING CO.

P. O. Box 107

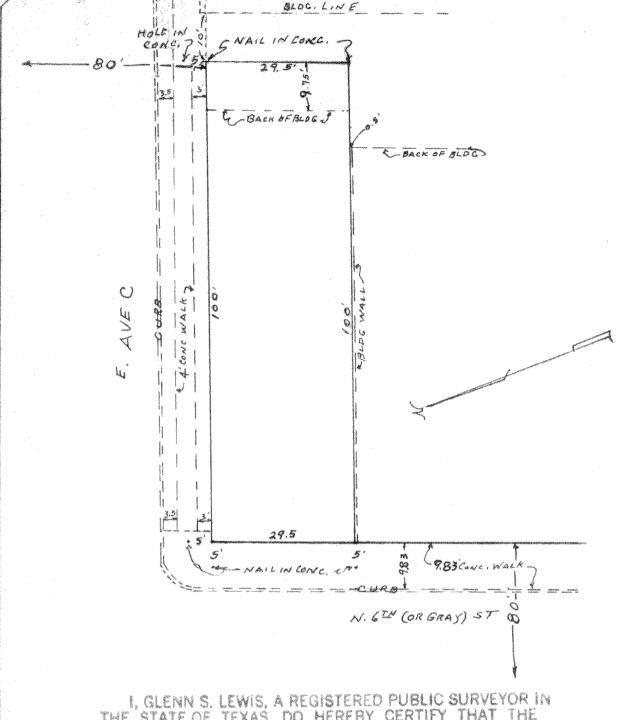
· 8 DONC ME 4-422/

KILLEEN, TEXAS

JOB = K 137 6 7 2446

CHK. 2-8-62 SUR. 3-15-54

RATLIFF BLDG LOT-10 BLOCK 9 ORIG. TOWN OF KILLEEN BELL COUNTY, TEXAS SCALE /" - 20.



I, GLENN S. LEWIS, A REGISTERED PUBLIC SURVEYOR IN THE STATE OF TEXAS, DO HEREBY CERTIFY THAT THE ABOVE PLAT IS A SURVEY MADE ON THE GROUND, AND IS TRUE AND CORRECT TO THE BEST OF MY BELIEF AND KNOWLEDGE.

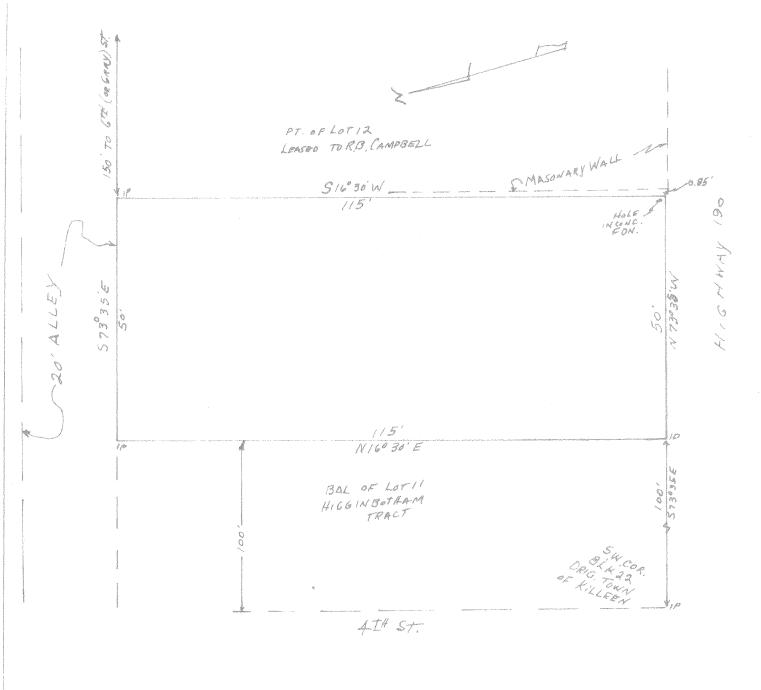
GLENN S. LEWIS
REGISTERED PUBLIC
SURVEYOR #472

STANDARD SURVEYING COPP. O. Box 107 - Phone

KILLEEN, TEXAS

NOV. 11, 1960

H.A. SANDERFER
THE N. 29.5 FEET
OF THE W. 100 FEET
LOTII, BLOCK II
ORIG. TOWN OF KILLEIN
BELL CO. TEXAS
SCALE 1"-20'
JOB K2142



THE STATE OF TEXAS, DO HEREBY CERTIFY THAT THE ASOVE CLASS A SURVEY MADE ON THE GROUND, AND AND KNOWLEDGE.

glena GLENN'S, I FWIS

REGISTERED PUBLIC

SURVEYOR #472

OLIN A. HIGGIN BOTHAM 70

R.B. CAMPBELL

E. SOFEET OF

LOTH BLOCK 22

ORIGINAL TOWN OF KILLEEN

BELL COUNTY, TEXAS SCALE 1 20

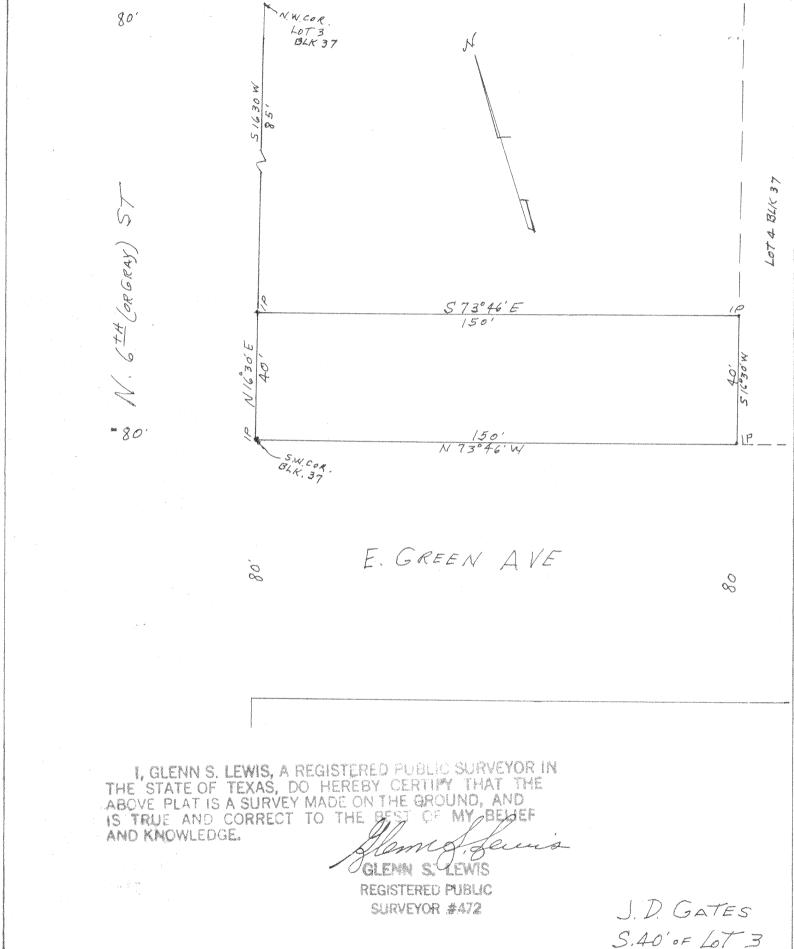
JOB 4K-2106

CHK JUNE 12,1962

STANDARD SUKVEYING UZ P. O. Box 107 -

KHIFEN TOYAS

Sur JULY 22,1466



P. O. Box 107 - Phone MF 4-422/
KILLEEN, TEXAS
JOBAK 25 20

MAR.14,1962

J. D. GATES

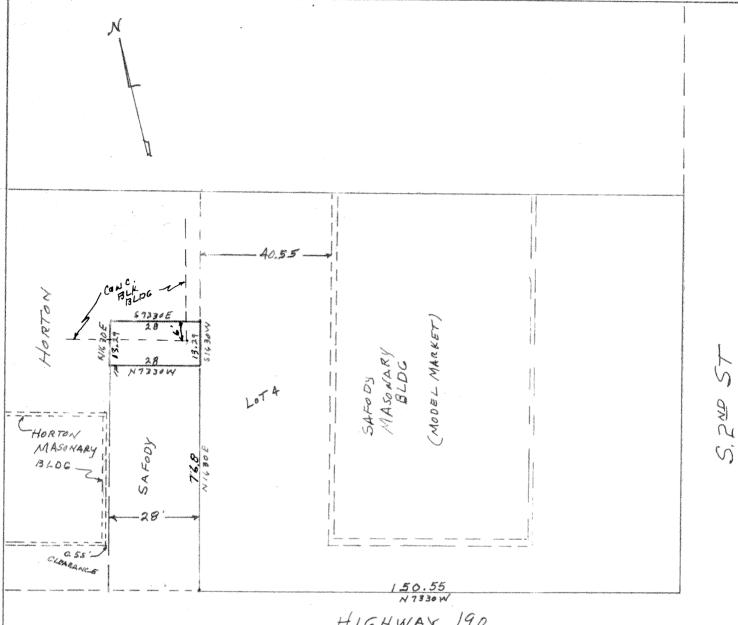
S.40' OF LOT 3

BLOCK 37

ORIG. TOWN OF KILLEEN

BELL COUNTY, TEXAS

SCALE 1'-30



HIGHWAY 190

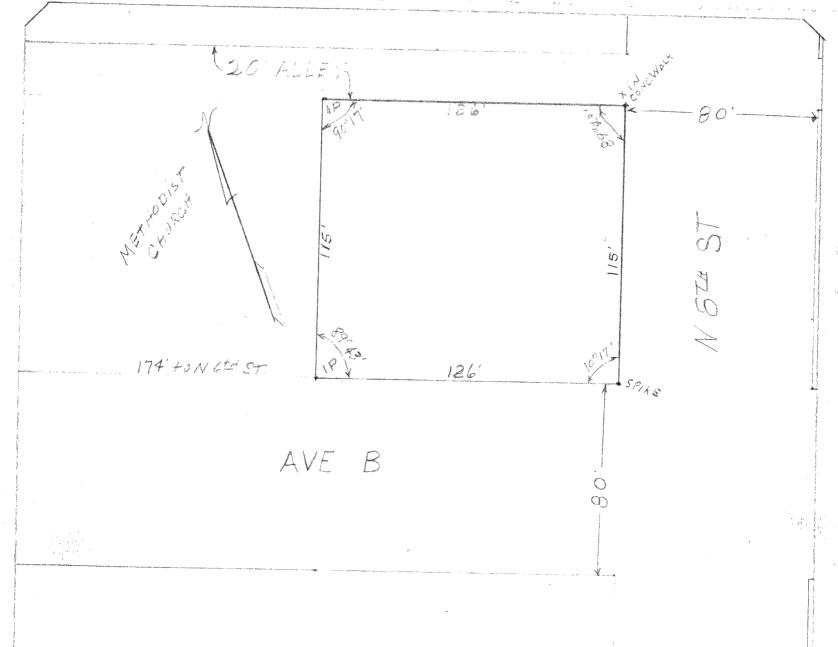
I, GLENN S. LEWIS, A REGISTERED PUBLIC SURVEYOR IN THE STATE OF TEXAS, DO HEREBY CERTIFY THAT THE ABOVE PLAT IS A SURVEY MADE ON THE GROUND, AND IS TRUE AND CORRECT TO THE SEST OF MY SELIES AND KNOWLEDGE.

> REGISTERED PUBLIC SURVEYOR #47%

STANDARD SURVEYING CO Proper ME4-422/ P. O. Pox 107 -KILLIAN, TEXAS

APR 25,1961

JOE SAFODY A.D. HOR TON PART OF LOT3 BLOCK 70 ORIGINAL TOWN SCALE 1"-30" BELL



I. GLENN S. LEWIS, A REGISTERED PUBLIC SURVEYOR IN THE STATE OF TEXAS, DO HEREBY CERTIFY THAT THE ABOVE PLAT IS A SURVEY MADE ON THE GROUND, AND IS TRUE AND CORRECT TO THE BEST OF MY BELIEF AND KNOWLEDGE.

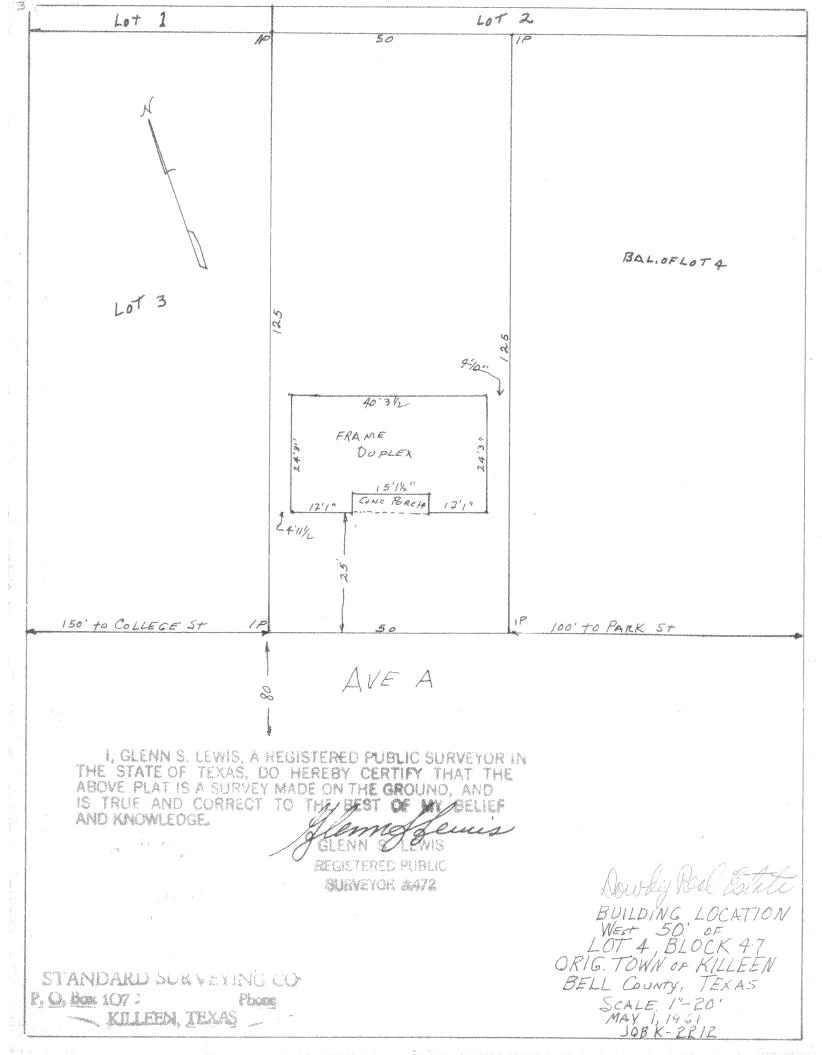
MODERN FOOD STORE E. 126 feet of Lot 4 Block 3


Original Town of Killeen Bell County, Texas

Scale 1" 401

August 11, 1958

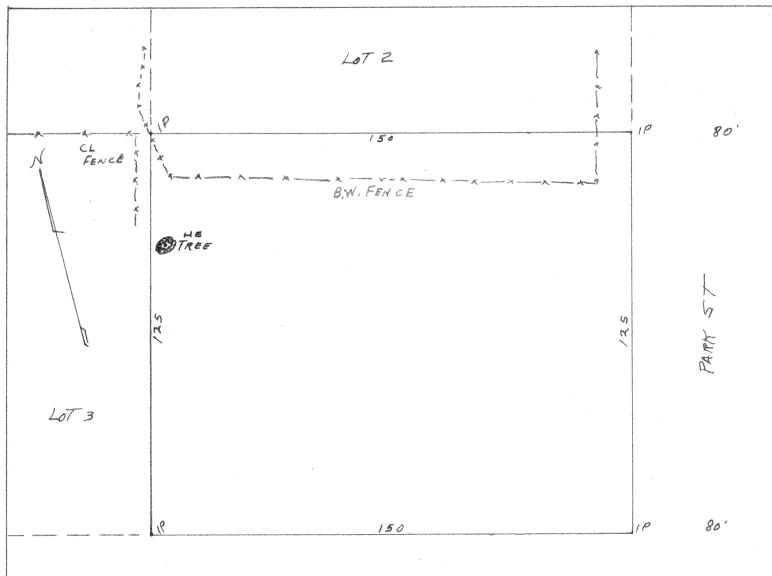
STANDARD SURVEYENG CO P. O Pox 107 -ELLUTHE ME 4-4036 KILLELN, TINAS





KILLERN, TEXAS MAY 22, 1962 JOB#K-2633

OFKILLEEN BELL GUNTY, TEXAS SCALE 1"- 30'



AVE B

I, GLENN S. LEWIS, A REGISTERED PUBLIC SURVEYOR IN THE STATE OF TEXAS, DO HEREBY CERTIFY THAT THE ABOVE PLAT IS A SURVEY MADE ON THE GROUND, AND IS TRUE AND CORRECT TO THE BEST OF MY BELIEF AND KNOWLEDGE.

> GLENN S. LEWIS REGISTERED PUBLIC SURVEYOR #472

STANDARD SURVEYING CO P. O. Box 107 -

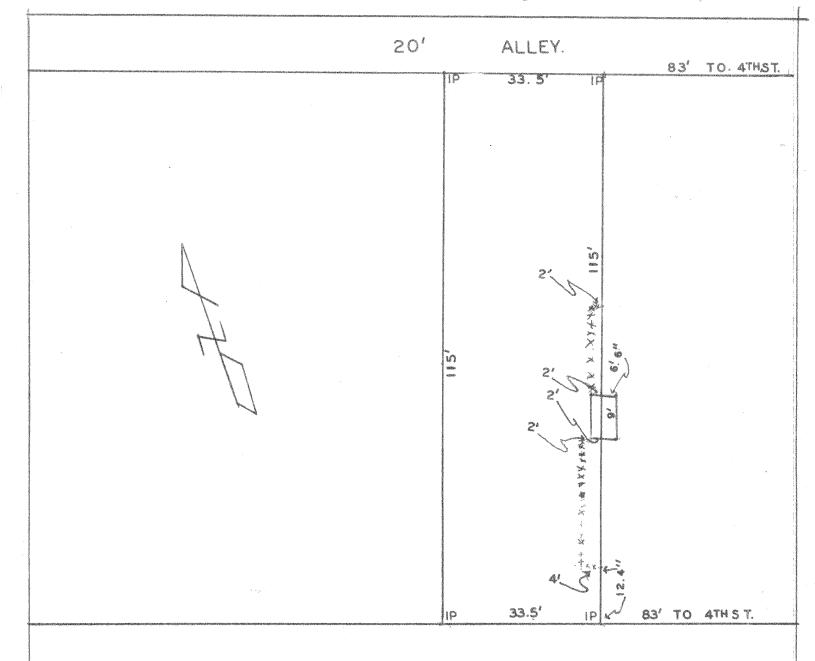
KILLEEN, TEXAS

JOB K- 2637

Phone ME4-4221

MAY 28,1962

LOT 4. BLOCK 54 ORIG. TO WN OF KILLEEN CITY OF KILLEEN BELL GUNTY, TEXAS SCALE /" - 30'



AV E.

В.

801

THE STATE OF TEXAS, DO HEREBY CERTIFY THAT THE ABOVE PLAT IS A SURVEY MADE ON THE GROUND, AND IS TRUE AND CORRECT TO THE BEST OF MY BELIEF AND KNOWLEGGE.

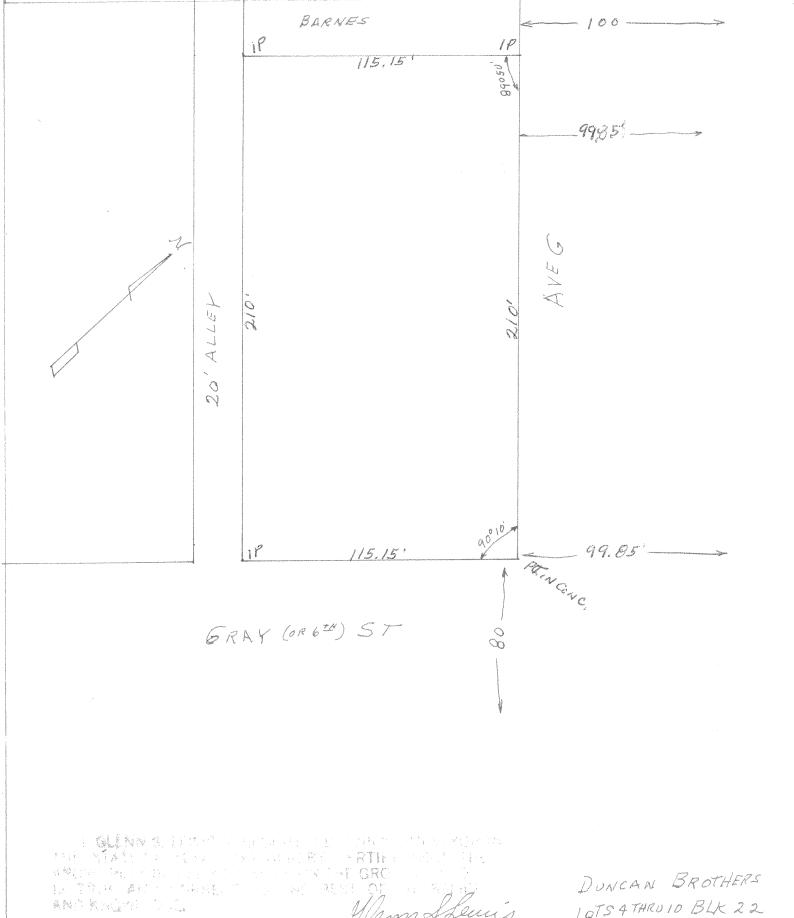
Ray Lott
E. 33.5 feet of
the West 67 feet of
Lot 4 Block 1
Original Town of Killeen
Bell County, Texas

Scale 1" - 201

September 30, 1958

STANDARD SURVEYING CO-

P. O. Box 107 -KILLEEN, TEXAS



P. G. Box 1 The Street Control of the Street

K19/4 69

DUNICAN BROTHERS

LOTS 4 THRU 10 BLK 22

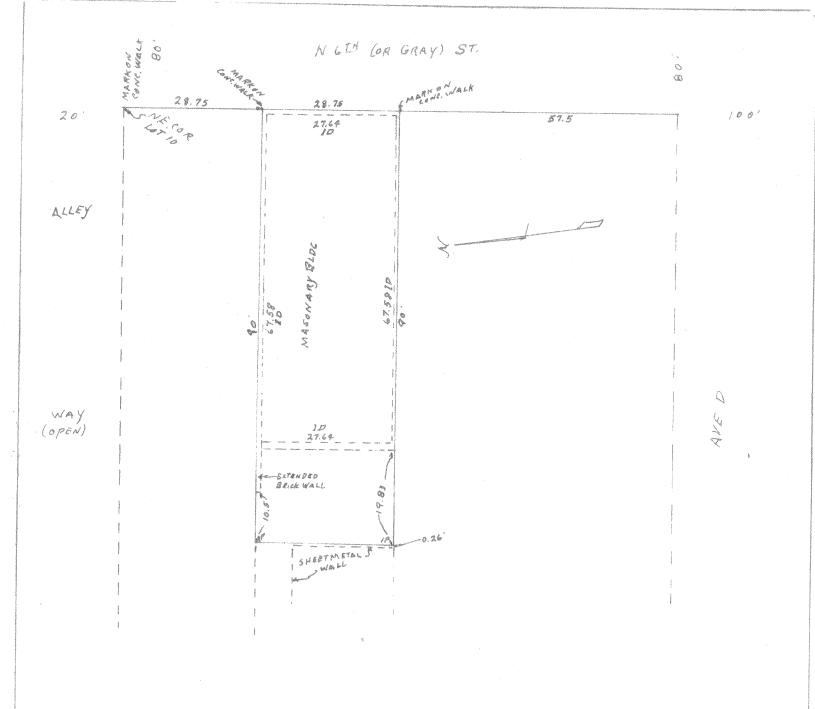
ORIG. TOWN

CITY OF KILLEEN

BELL CO., TEXAS

SCALE 1"-40'

NOV. 24, 1959



I. GLENN S. LEWIS, A REGISTERED PUBLIC SURVEYOR IN THE STATE OF TEXAS, DO HEREBY CERTIFY THAT THE ABOVE PLAT IS A SURVEY MADE ON THE GROUND, AND IS TRUE AND CORRECT TO THE BEST OF MY BELIEF AND KNOWLEDGE.

> GLENN S. YEWS FEGISTERED PUBLIC

SURVEYOR #472

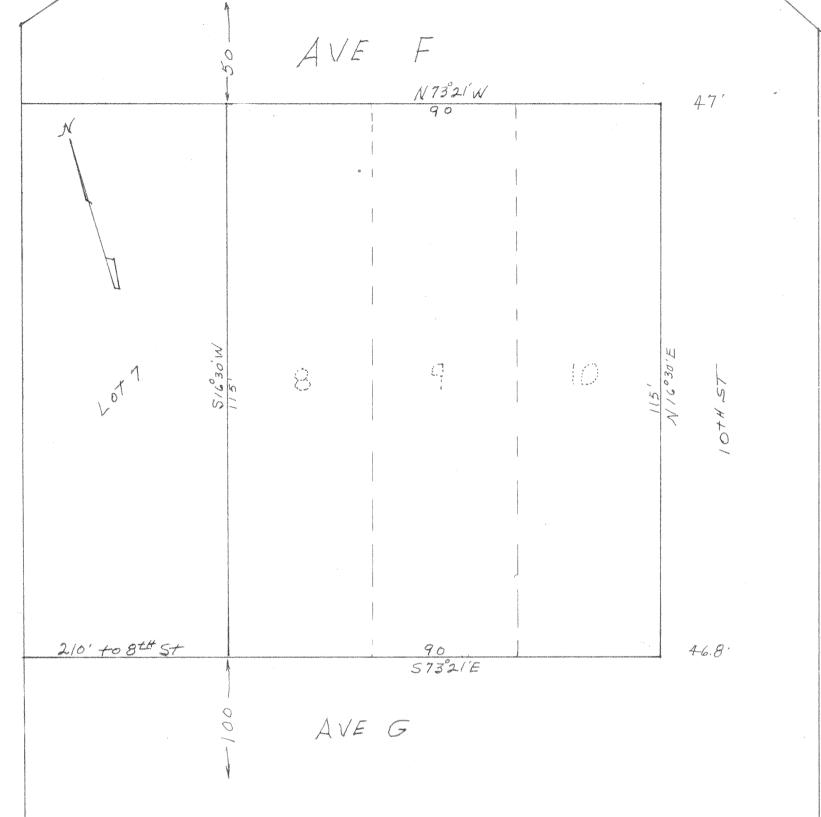
STANDARD SUKVEYING CO P. O. Box 107

KILLEEN, TEXAS

JOB # K- 2657

JUNE 12,1962

DONA HUE ESTATE PARTOFLOTS 8,9\$10 BLOCK 10 ORIG. TOWN OF KILLEEN BELL COUNTY, TEXAS SCALE /'- 20.

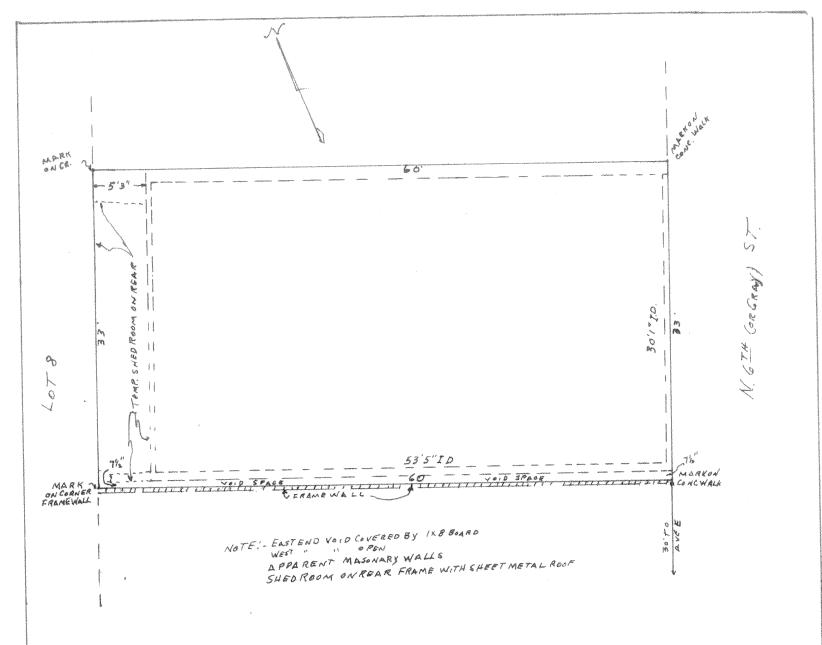


I, GLENN S. LEWIS, A REGISTERED PUBLIC SURVEYOR IN
THE STATE OF TEXAS, DO HEREBY CERTIFY THAT THE
ABOVE PLAT IS A SURVEY MADE ON THE GROUND, AND
IS TRUE AND CORRECT TO THE BEST OF MY BELIEF
AND KNOWLEDGE.

STANDARD SURVEYING CO.
P. Q. Box 107: Phong

KILLEEN, TEXAS

WILLIE LEE HERRING
LOTS 8,9 \$ 10
BLOCK 20
ORIGINAL TOWN
CITY OF KILLEEN
BELL COUNTY, TEXAS
SCALE 1"- 20"



THE STATE OF TEXAS, DO HEREBY CERTIFY THAT THE ABOVE PLAT IS A SURVEY MADE ON THE GROUPS AND IS TRUE AND CORRECT TO THE ONLY THAT THE AND YOUR PLATES. AND KNOWLEDGE GLENN S. LEWIS REGISTERED PUBLIC SURVEYOR #472

STANDARD SUKVEYING CO Phone: P. O. Box 107 -KILLEEN, TEXAS

108 #K-2643

JUNE 4, 1962

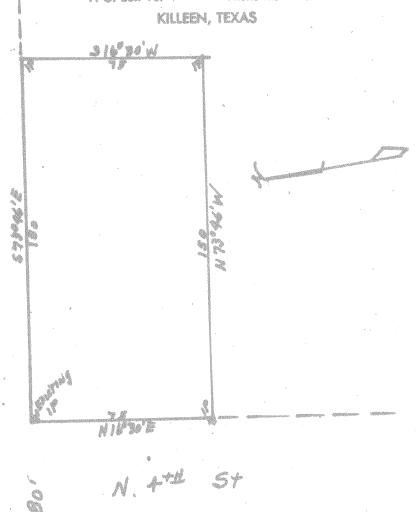
DONAHUE ESTATE PART OF LOTS 9\$10 BLK 14 ORIGINAL TOWN OF KILLEEN BELL COUNTY, TEXAS SCALE 1"-10.

GLENN S. LEWIS
REGISTERED PUBLIC SURVEYOR
SOLE OWNER

STANDARD SURVEYING CO.

• P. O. Box 107

Phone ME 4-4221



I, GLENN S. LEWIS, A REGISTERED PUBLIC SURVEYOR IN
THE STATE OF TEXAS, DO HEREBY CERTIFY THAT THE
ABOVE PLAT IS A SURVEY MADE ON THE GROUND, AND
TRUE AND CORRECT TO THE BEST SE MY FELIEF.



REGISTERED PUBLIC SURVEYOR #472 KILLEEN LODGE *//25

A. F. & A. M.

N. 75 of LOT 1

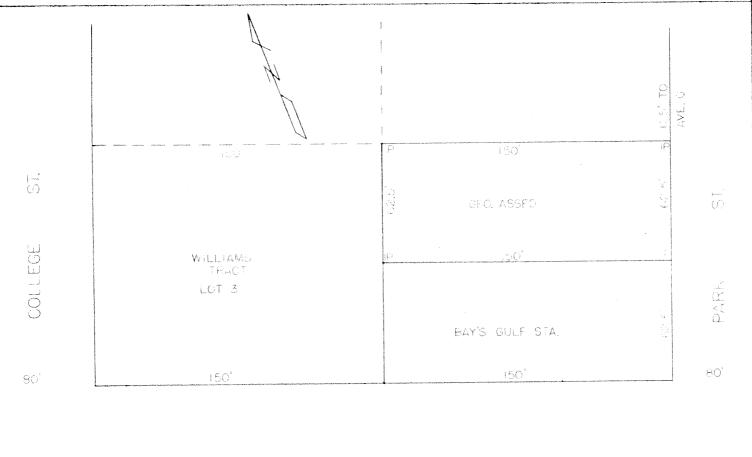
BLOCK 4-3

ORIGITOWN OF KILLEEN

BELL COUNTY TEXAS

SCALE 1' - 40

MAY 20 1941



U.S. HIGHWAY 190

Č

I, M. A.MOSS, A HUGICITERED PORTER TO THE ENGINEER OF THE STATE OF TEXAL. DO CERTOR FRANCE THE ABOVE PLAT WAS MADE FROM A DERVEY OF THE SECT. AND IS CORRECT TO THE BEST OF MY BELVE THE TWO LADGE.

M. a. Miras

-4 mg



GEO. ASSED

N. HALF OF LOT 4, BLK. 69, ORIG.

TOWN OF KILLEEN, BELL CO., TEXAS




ORIGINAL TOWN OF KILLEEN

AVENUE C AVENUE C 5.71°00'00'E. 2727] 59 AVENUE D N. 70° 57'03"W. 28381 ABANDONED AVENUE 'D' (VOL. 1758 PG. 889) AVENUE 'E'

KNOW ALL MEN BY THESE PRESENTS, that K. B. C. CORPORATION, whose address is P.O. Box 579, Killeen, Texas, 76540, being the sole owner of that certain 1.598 acre tract out of the Alex Thompson Survey, Abstract No. 813, which is more fully described in the Dedication of a REPLAT OF LOTS 1 AND 2, BLOCK 59, ORIGINAL TOWN OF KILLEEN, as shown by the plat hereof, attached hereto, and made a part hereon, and approved by the Planning and Zoning Commission of the City of Killeen, Bell County, Texas, and K. B. C. CORPORATION does hereby adopt said REPLAT OF LOTS 1 AND 2, BLOCK 59, ORIGINAL TOWN OF KILLEEN, as an Addition to the City of Killeen, Bell County, Texas, and hereby dedicates to said City of Killeen all streets, avenues, roads, drives and alleys shown on said plat, the same to be used as public thoroughfares and for the installation and maintenance of public utilities when and as authorized by the City of Killeen. The utility easements shown on said plat are dedicated to said City for the installation and maintenance of any and all public utilities, which the City may install or permit to be installed or maintained.

GENERAL MANAGER

BEFORE ME, the undersigned, a Notary Public in and for said County and State, on this day personally appeared Chuck Davis, known to me to be the person whose name is subscribed to the foregoing instrument and acknowledged to me that the same was the act of said K. B. C. CORPORATION, and that they executed the same for the purpose and consideration therein



I, the undersigned, Chairman of the Planning and Zoning Commission of the City of Killeen, hereby certify that this minor subdivision plat, as shown hereon, conforms to the requirements and standards of the City of Killeen Subdivision Regulations and was duly approved by said Commission on the 24th day of 4th 1987.

& ZONING COMMISSION

FILED FOR RECORD this 9TH day of MAY , 1989 , in Cabinet B , Slide 171-B , Plat Records of Bell County,

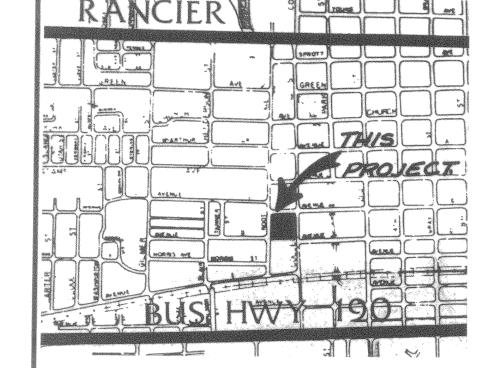
KNOW ALL MEN BY THESE PRESENTS,

That I, GALE E. MITCHELL, Registered Public Surveyor, do hereby certify that I did prepare this plat from an actual and accurate survey of the land, that the corner monuments shown thereon were properly placed under my personal supervision in accordance with the subdivision regulations of the City of Killeen, Texas, and this subdivision is within the City Limits of Killeen, Texas.



1-COT 1.598 AC.

Gale E. Mitchell Registered Public Surveyor No. 1602



VICINITY MAP

NOT TO SCALE

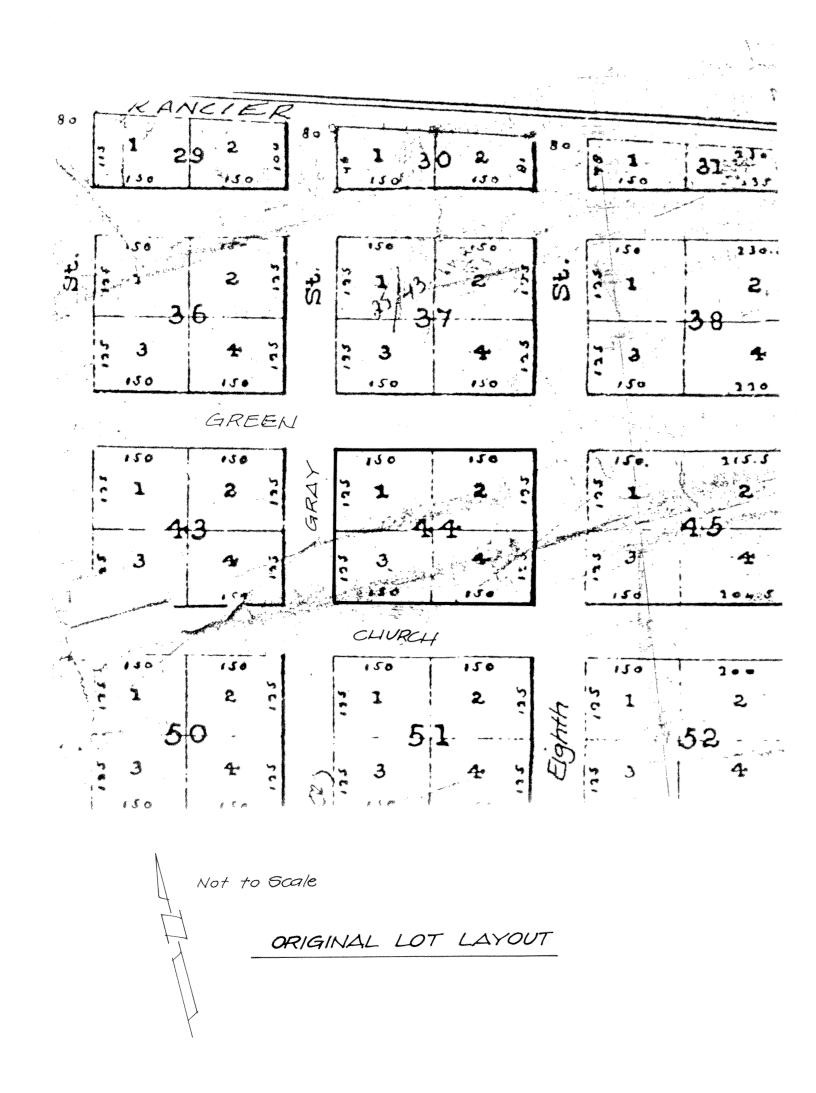
NOTE: ALL EASEMENTS MAY BE USED FOR UTILITY AND/OR DRAINAGE PURPOSES.

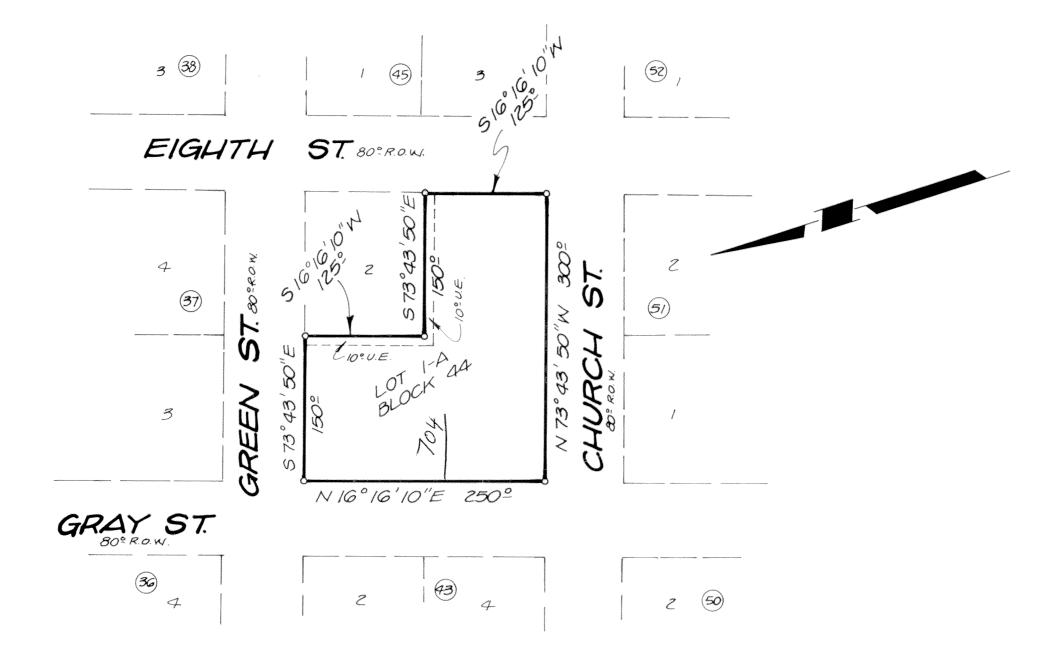
FINAL PLAT A REPLAT OF COTS / AND Z BLOCK 59 REVISIONS ORIGINAL TOWN OF KILLEEN No. Date KILLEEN , BELL COUNTY , TEXAS ENGINEERING & SURVEYING Temple

DEVELOPER: K.B.C. CORPORATION

Sheet No. ____ of ____

3855-0





PROJECT O HEIGHTS PATTON VICINITY MAP NOT TO SCALE

Utility Easements, except as shown, are 20.00 feet wide, 10.00 feet each side of centerline of utilities as built, together with the right of ingress and egress for the purpose of construction, improving, inspecting, maintaining, operating and removing said lines and appurtenances; and the right at all times to cut away and keep clear of said lines and appurtenances all trees and other obstructions which, in the sole judgment of Grantee, may endanger or interfere with the proper maintenance and operation of said line. Grantor shall not make changes in the grade, elevation, or contour of the land, or construct berms, pools, lakes, ponds or other improvements on easement after utilities are built, which will interfere with the exercise by Grantee of the rights herein granted.

KNOW ALL MEN BY THESE PRESENTS, that American State Bank, a Corporation, whose address is Church & Gray Streets, Killeen, Texas, 76541, being the sole owner of that certain 1.291 acre tract out of the Alex Thompson Survey, Abstract No. 813, which is more fully described in the Dedication of REPLAT OF LOTS 1, 3, & 4, BLOCK 44, ORIGINAL TOWN OF KILLEEN, as shown by the plat hereof, attached hereto, and made a part hereon, and approved by the Planning and Zoning Commission of the City of Killeen, Bell County, Texas, and American State Bank, a Corporation, does hereby adopt said REPLAT OF LOTS 1, 3, & 4, BLOCK 44, ORIGINAL TOWN OF KILLEEN, as an Addition to the City of Killeen, Bell County, Texas, and hereby dedicate to said City all streets, avenues, roads, drives and alleys shown on said plat, the same to be used as public thoroughfares and for the installation and maintenance of any and all public utilities when and as authorized by the City of Killeen. The utility easements shown on said plat are dedicated to said City for the installation and maintenance of any and all public utilities, which the City may install or permit to be installed or maintained.

AMÉRICAN STATE BANK

BEFORE ME, the undersigned, a Notary Public in and for said County and State, on this day personally appeared Cecil Carter, known to me to be the person whose name is subscribed to the foregoing instrument and acknowledged to me that the same was the act of said Cecil Carter, and that he executed the same for the purpose and consideration therein

GIVEN UNDER MY HAND AND SEAL OF OFFICE, THIS 22nd DAY OF January, 1992.

APPROVED this the 13th day of January, 1992, by the Planning Commission of the City of Kilveen, Bell County, Texas.

Reliecca Censer son SECRETARY, PLANNING COMMISSION

FILED FOR RECORD this 30th day of Jow , 19 93 , in Cabinet _______, Slide ________, Plat Records of Bell County, Texas.

KNOW ALL MEN BY THESE PRESENTS, that I, Bruce M. Harmon, Registered Professional Land Surveyor, do hereby certify that I did prepare this plat from an actual and accurate survey of the land, that the corner monuments shown thereon were properly placed under my personal supervision in accordance with the subdivision regulations of the City of Killeen, Texas, and this subdivision is within the City Limits of Killeen, Bell County, Texas.



EMHan. Bruce M. Harmon Registered Professional Land Surveyor No. 4482

FINAL PLAT

1 LOT 1.291 ACRE

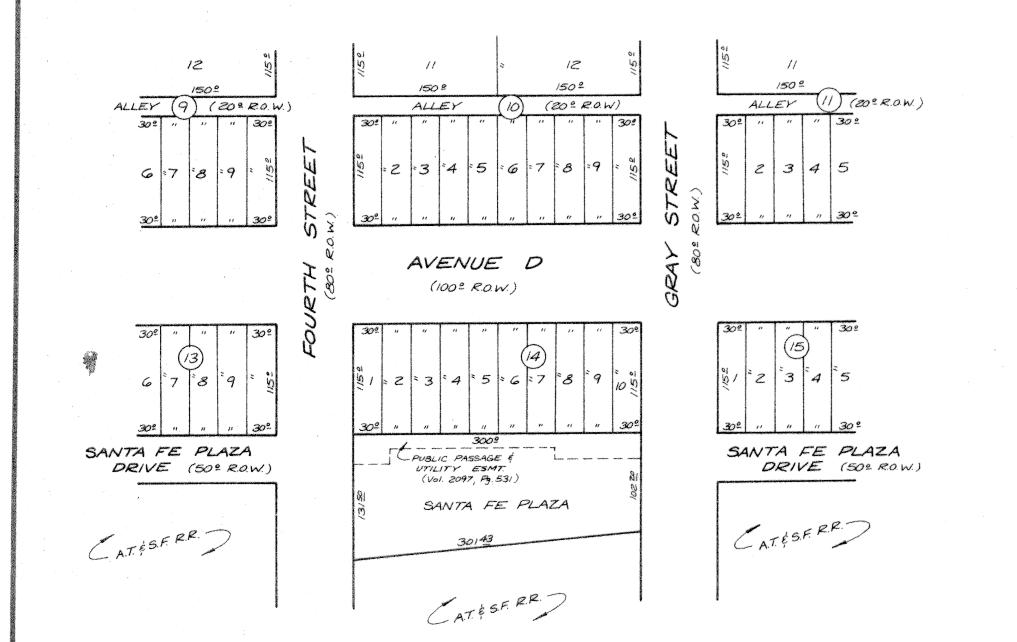
REPLAT OF LOTS 1,3, &4, BLOCK 44, ORIGINAL TOWN OF KILLEEN, BELL COUNTY, TEXAS

American State Bank

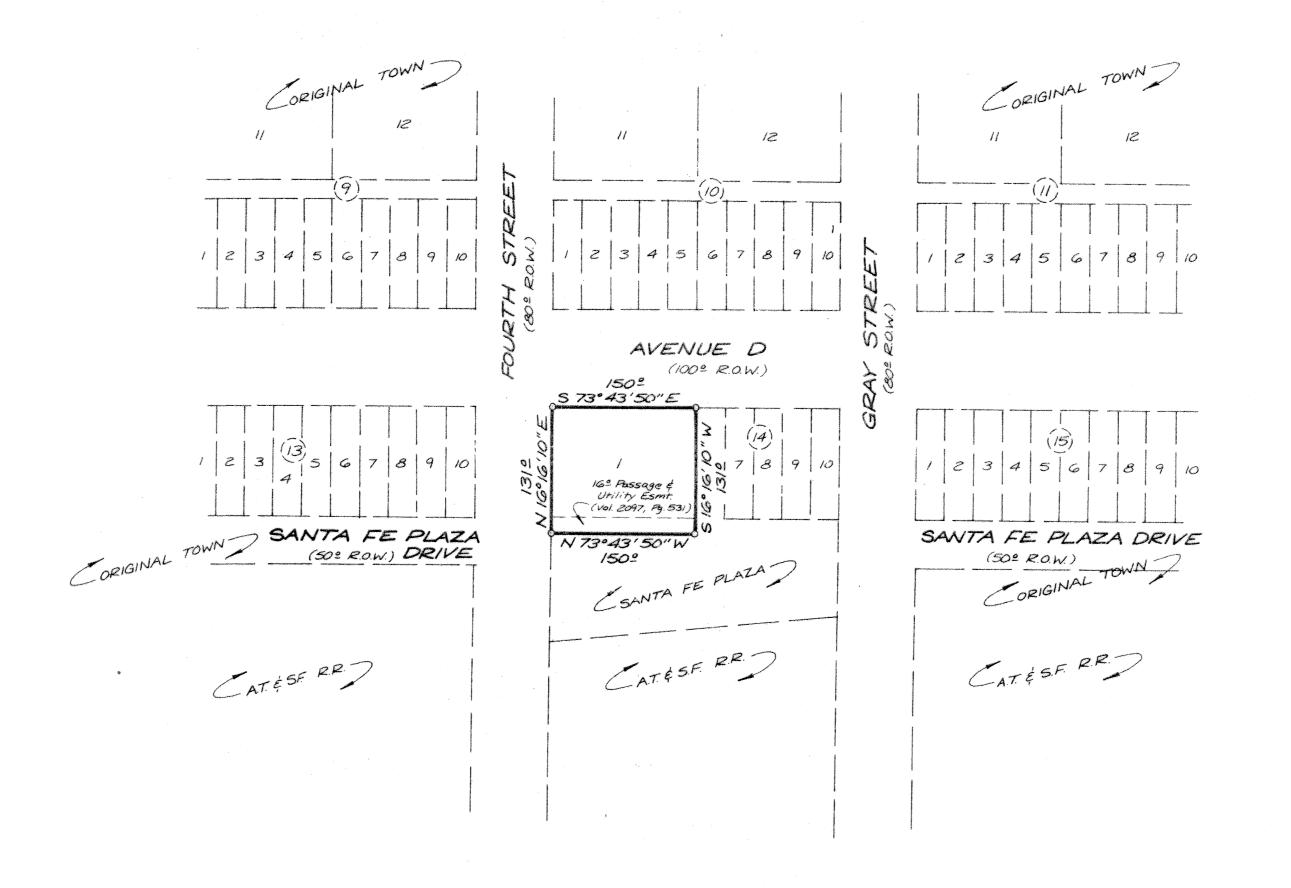
HARMON & ASSOCIATES - Killeen, Texas 1"=100° 957-C 957-D

Ref: 68/46

BH



BLOCK 14, ORIGINAL TOWN OF KILLEEN, AS RECORDED IN VOL. 49, PAGE 58, DEED RECORDS OF BELL COUNTY, TEXAS.



KNOW ALL MEN BY THESE PRESENTS, that the CITY OF KILLEEN, whose address is P.O. Box 1329, Killeen, TX 76540, being the sole owners of that certain 0.451 acre tract out of the Alex Thompson Survey, Abstract No. 813, which is more fully described in the Dedication of the REPLAT OF LOTS 1-5, BLOCK 14, ORIGINAL TOWN OF KILLEEN, Bell County, Texas, as shown by the plat hereof, attached hereto, and made a part hereon, and approved by the Planning and Zoning Commission of the City of Killeen, Bell County, Texas, and the CITY OF KILLEEN does hereby adopt said REPLAT OF LOTS 1-5, BLOCK 14, ORIGINAL TOWN OF KILLEEN, Bell County, Texas, as an Addition to the City of Killeen, Bell County, Texas, and hereby dedicates to said City of Killeen all streets, avenues, roads, drives and alleys shown on said plat, the same to be used as public thoroughfares and for the installation and maintenance of public utilities when and as authorized by the City of Killeen. The utility easements shown on said plat are dedicated to said City for the installation and maintenance of any and all public utilities, which the City may install or permit to be installed or maintained.

BEFORE ME, the undersigned, a Notary Public in and for said County and State, on this day personally appeared Dr. Sidney E. Young, Mayor, City of Killeen, known to me to be the person whose name is subscribed to the foregoing instrument and acknowledged to me that the same was the act of said City of Killeen, and that they executed the same for the purpose and consideration therein expressed.

GIVEN UNDER MY HAND AND SEAL OF OFFICE, this the 20th day of February, 1987

I, the undersigned, Chairman of the Planning and Zoning Commission of the City of Killeen, hereby certify that this minor subdivision plat, as shown hereon, conforms to the requirements and standards of the Coty of Killeen Subdivision Regulations and was duly approved by said Commission on the day of February, 1987

SECRETARY, PLANNING & ZONING COMMISSION

FILED FOR RECORD this 4 day of APPIL 19 87 in Cabinet B , Slide 63-B, Plat Records of Bell County, Texas.

VOL. 2291 PG. 49

KNOW ALL MEN BY THESE PRESENTS,

That I, GALE E. MITCHELL, Registered Public Surveyor, do hereby certify that I did prepare this plat from an actual and accurate survey of the land, that the corner monuments shown thereon were properly placed under my personal supervision in accordance with the subdivision regulations of the City of Killeen, Texas, and this subdivision is within the City Limits of Killeen, Texas.



1 Lot-0.451 Acres

De Mikel Gale E. Mitchell Registered Public Surveyor No. 1602

FINAL PLAT

REPLAT OF LOTS 1-5, BLOCK 14 ORIGINAL TOWN OF KILLEEN REVISIONS No. Date

KILLEEN, BELL COUNTY, TEXAS

Temple

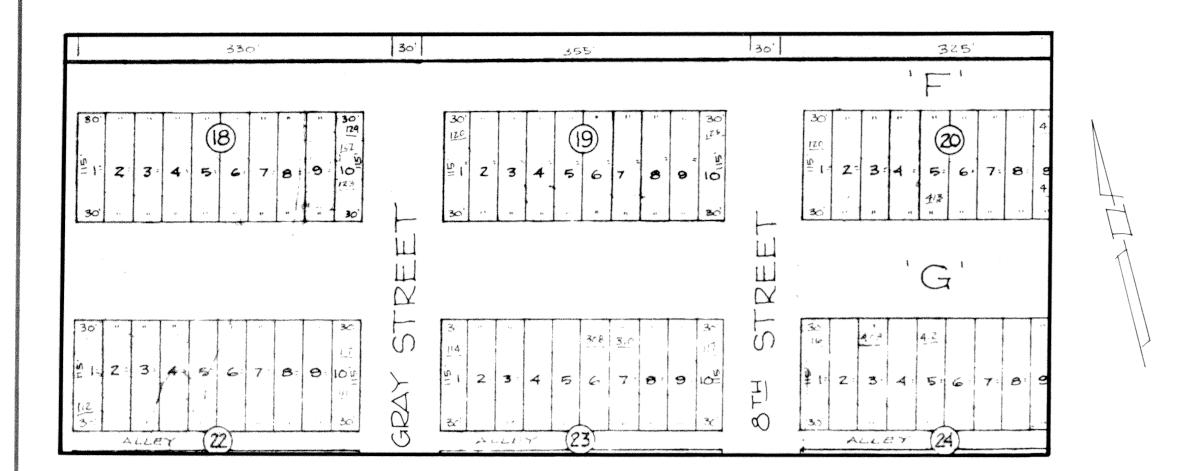
ENGINEERING & SURVEYING

DEVELOPER: CITY OF KILLEEN DWG. NO. 3262-0

SCALE: DRAWN BY: REF. NO. 1" = 100° TS 2474-C

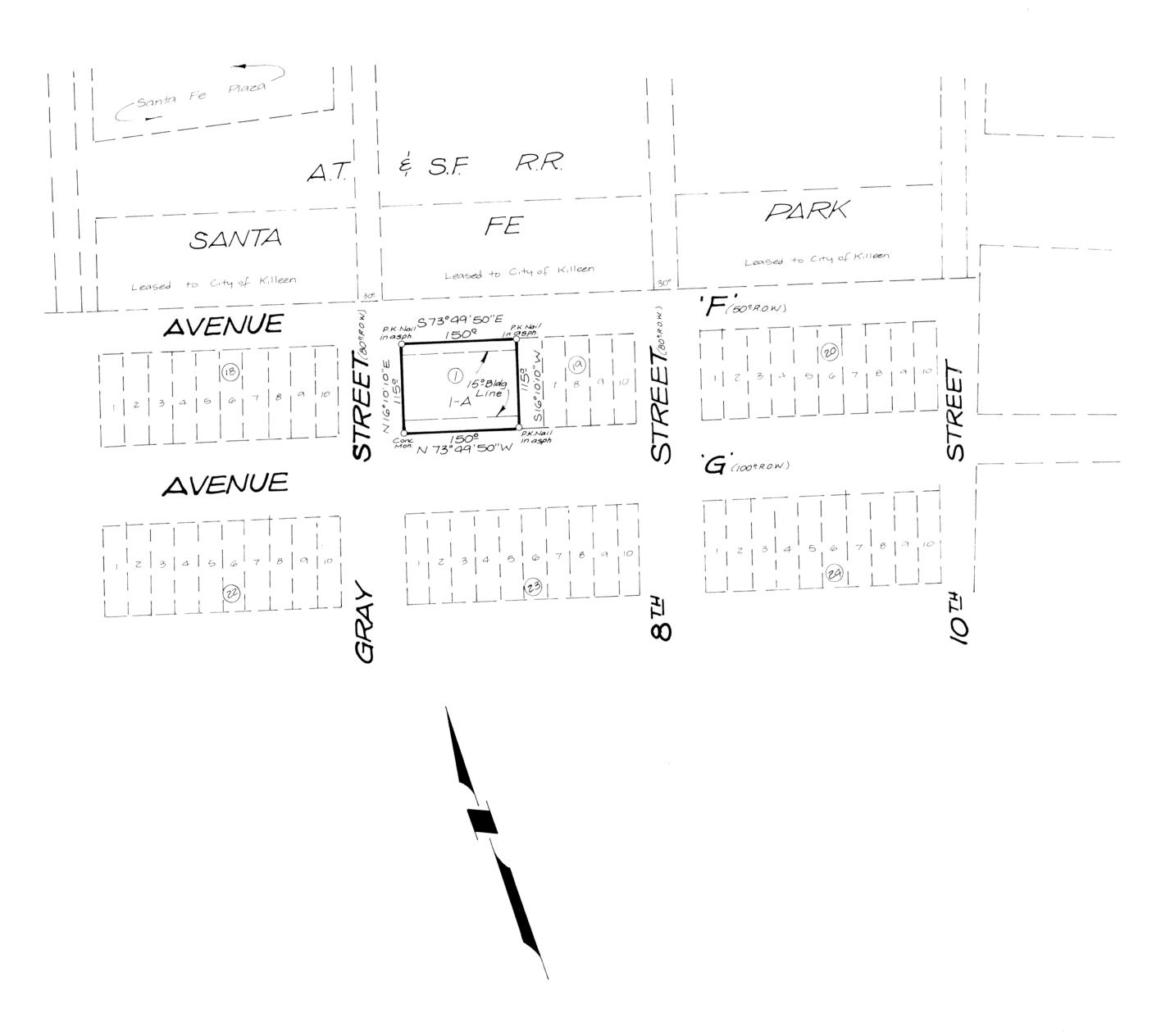
VICINITY MAP

Not to Scale



ORIGINAL LOT LAYOUT

Scale: 1"=1000




Utility Easements, except as shown, are 20.00 feet wide, 10.00 feet each side of centerline of utilities as built, together with the right of ingress and egress for the purpose of construction, improving, inspecting, maintaining, operating and removing said lines and appurtenances; and the right at all times to cut away and keep clear of said lines and appurtenances all trees and other obstructions which, in the sole judgment of Grantee, may endanger or interfere with the proper maintenance and operation of said line. Grantor shall not make changes in the grade, elevation, or contour of the land, or construct berms, pools, lakes, ponds or other improvements on easement after utilities are built, which will interfere with the exercise by Grantee of the rights herein granted.

KNOW ALL MEN BY THESE PRESENTS, that Union State Bank of Florence, whose address is 100 E. Main Street, Florence, Texas, 76527, being the sole owner of that certain 0.396 acre tract out of the Alex Thompson Survey, Abstract No. 813, which is more fully described in the Dedication of REPLAT OF LOTS 1, 2, 3, 4, & 5, BLOCK 19, ORIGINAL TOWN OF KILLEEN, as shown by the plat hereof, attached hereto, and made a part hereon, and approved by the Planning and Zoning Commission of the City of Killeen, Bell County, Texas, and Union State Bank of Florence, does hereby adopt said REPLAT OF LOTS 1, 2, 3, 4, & 5, BLOCK 19, ORIGINAL TOWN OF KILLEEN, as an Addition to the City of Killeen, Bell County, Texas, and hereby dedicate to said City all streets, avenues, roads, drives and alleys shown on said plat, the same to be used as public thoroughfares and for the installation and maintenance of any and all public utilities when and as authorized by the City of Killeen. The utility easements shown on said plat are dedicated to said City for the installation and maintenance of any and all public utilities, which the City may install or permit to be, installed or maintained.

UNION STATE BANK OF FLORENCE Randy Sutton, Vice President

BEFORE ME, the undersigned, a Notary Public in and for said County and State, on this day personally appeared RANDY SUTTON, known to me to be the person whose name is subscribed to the foregoing instrument and acknowledged to me that the same was the act of said RANDY SUTTON, and that he executed the same for the purpose and consideration therein expressed.

GIVEN UNDER MY HAND AND SEAL OF OFFICE, THIS / DAY OF July 1970.



NOTARY PUBLIC FOR STATE OF TEXAS

APPROVED this the 14th day of May , 1940, by the Planning Commission of the City of Killeen, Bell County, Texas.

APPROVED this the 12th day of June , 19 90 , by the City Council OF KILL OF the City of Killen, Bell County, Texas.

FILED FOR RECORD this 17th day of Quay, 1990, in Cabinet Slide 198-A, Plat Records of Bell County, Texas.

KNOW ALL MEN BY THESE PRESENTS, that I, Bruce M. Harmon, Registered Professional Land Surveyor, do hereby certify that I did prepare this plat from an actual and accurate survey of the land, that the corner monuments shown thereon were properly placed under my personal supervision in accordance with the subdivision regulations of the City of Killeen, Texas, and this subdivision is within the City Limits of Killeen, Bell County, Texas.



Bruce M. Harmon
Pagistered Professional Land Surveyor No. 4482

Final Plat

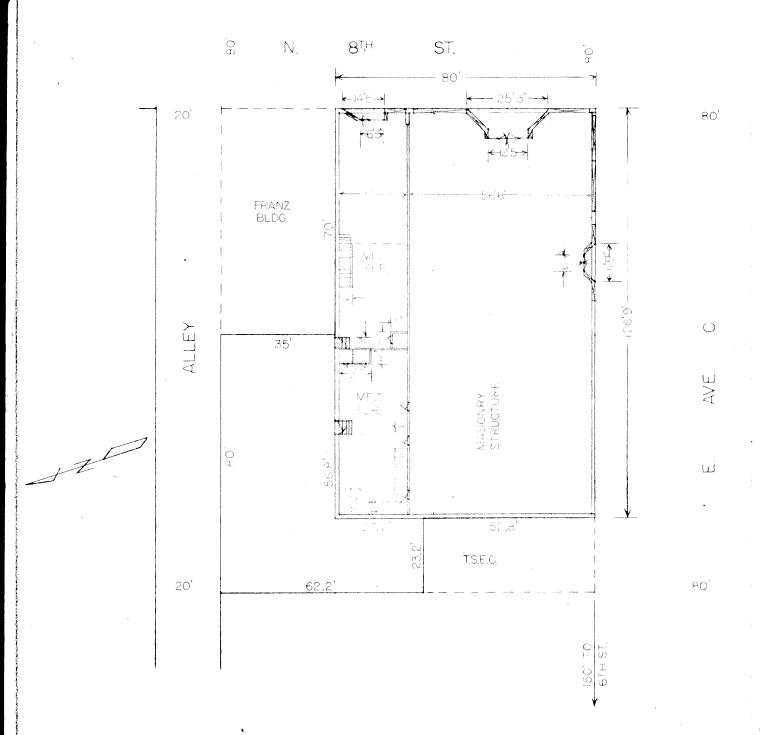
Replat of Lots 1,2,3,4 \$5, Block 19, Original Town of Killeen,

Killeen, Bell County, Texas

HARMON & ASSOCIATES

Killeen Texas DESIGNED CHECKED DRAWN March '90 Ref. 61/45 DAK 856-D

1-Lot 0.396 Acre



I, M. A. MOSS, A REGISTERED PROFESSION A ENGINEER OF THE STATE OF LEXAS, DO CERTERY HAT BE ARRIVED PLAT WAS MADE FROM A SURVEY OF THE SHE, AND IS CORRECT TO THE BEST OF MY EXILED AT MINIMILEDGE.

M. a. Mpose

STANDARD SERVICETO (12.0)
P.O.P. × 107 × 205 SEC SECTION (12.10)
KALLELIN, 1.10 S

ALFRED SCHULZE :
PART OF LOT 4, BLK, 7, ORIG.
TOWN OF KILLEEN, BELL CO., TEXAS
SCALE !"= 30'

A.T. & S.F. R.R.

	AV	ENUE F	
9 9 10 5	STREET	AVENUE G AVENUE G	
7 8 = 9 = 10 \$	五四	30° " " " " " " 30° Q	**CHARGE OF CO

LOTS I THRU & BLOCK 20, ORIGINAL TOWN OF KILLEEN, AS RECORDED IN VOL. 49, PG. 58 DEED RECORDS OF BELL COUNTY, TEXAS.

A.		CATESE RR.
A.T. & S.F. R.R.	A.T. E.S.F. R.R.	
Predicting from continuous state. Security of control personal. Advantages control personal and advantages control personal advantages control personal advantages control personal advantages control personal advantages con		
AVENUE F	104 ° € 572° 18'56" E	
CORIGINAL TOWN (19)	Quantities and the second seco	F. POLLARD
2 3 4 5 6 7 8 9 10	1 1 3 1 2 3 3 3 3 3 3 3 3 3 3 3 3 3 3 3	
	W Z N X	
AVENUE 6	N 72° 18'56 W	Angeles and Angele
(700 = N.O.W.)	3 0	
	00 % [] (of 1) (of	B. PARKER E R.D. SUTTON
2 3 4 5 6 . 8 9 10	2 (RE 3,4 AL) 8 9 10 \$1 00 00 00 00 00 00 00 00 00 00 00 00 00	
	TOWN 2 OP 3A	
(23)	IGINAL TOWN	A.J. PATEL
// // // // // // // // // // // // //	11 12	
	"	

KNOW ALL MEN BY THESE PRESENTS, that RONALD H. ESPOSITO, whose address is 120 North 8th, Killeen, TX, 76541, being the sole owner of that certain 0.276 acre tract out of the Alex Thompson Survey, Abstract No. 813, which is more fully described in the Dedication of the REPLAT OF ALL OF LOTS 1, 2, 3, AND PART OF LOT 4, BLOCK 20, ORIGINAL TOWN, KILLEEN, BELL COUNTY, TEXAS, as shown by the plat hereof, attached hereto, and made a part hereon, and approved by the Planning and Zoning Commission of the City of Killeen, Bell County, Texas, and RONALD H. ESPOSITO does hereby adopt said REPLAT OF ALL OF LOTS 1, 2, 3, AND PART OF LOT 4, BLOCK 20, ORIGINAL TOWN, KILLEEN, BELL COUNTY, TEXAS, as an Addition to the City of Killeen, Bell County, Texas, and hereby dedicates to said City of Killeen all streets, avenues, roads, drives and alleys shown on said plat, the same to be used as public thoroughfares and for the installation and maintenance of public utilities when and as authorized by the City of Killeen. The utility easements shown on said plat are dedicated to said City for the installation and maintenance of any and all public utilities, which the City may install or permit to be installed or maintained.

BEFORE ME, the undersigned, a Notary Public in and for said County and State, on this day personally appeared Ronald H. Esposito, known to me to be the person whose name is subscribed to the foregoing instrument and acknowledged to me that the same was the act of said Ronald H. Esposito, and that he executed the same for the purpose and consideration therein expressed.

GIVEN UNDER MY HAND AND SEAL OF OFFICE, this the 4th

I, the undersigned, Chairman of the Planning and Zoning Commission of the City of Killeen, hereby certify that this minor subdivision plat, as shown hereon, conforms to the requirements and standards of the City of Killeen Subdivision Regulations and was duly approved by said Commission on the 14th day of Suptember, 19 87

& ZONING COMMISSION

FILED FOR RECORD this 4 day of JANUARY 19 88 11. Cabinet B , slide 113.8; Plat Records of Bell County,

VOL. 2371 PG. 371

KNOW ALL MEN BY THESE PRESENTS,

That I, GALE E. MITCHELL, Registered Public Surveyor, do hereby certify that I did prepare this plat from an actual and accurate survey of the land, that the corner monuments shown thereon were properly placed under my personal supervision in accordance with the subdivision regulations of the City of Killeen, Texas, and this subdivision is within the City Limits of Killeen, Texas.

Gale E. Mitchell Registered Public Surveyor No. 1602

FINAL PLAT

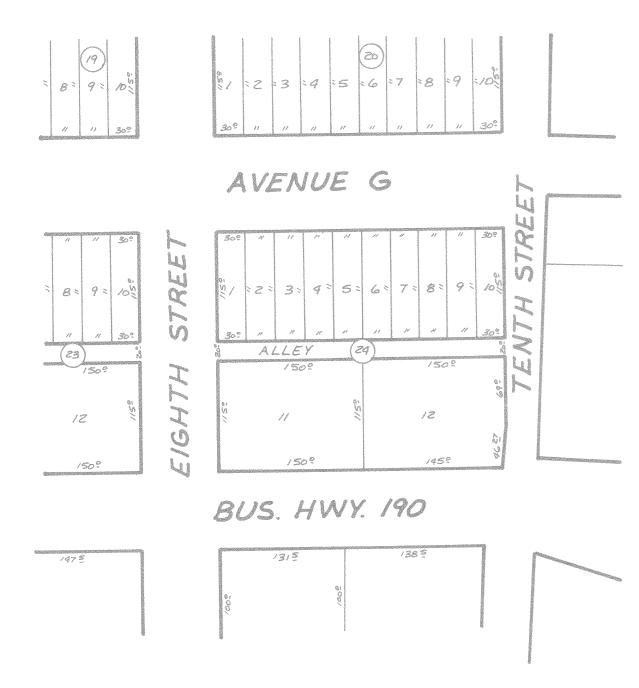
/ LOT 0.276 ACRES

REPLAT OF ALL OF LOTS 1,2,3, AND PART OF LOT 4 BLOCK 20, REVISIONS ORIGINAL TOWN, No. Date

KILLEEN, BELL COUNTY, TEXAS

DEVELOPER: DRAWN BY: REF. NO. SCALE: 591/41

VICINITY MAP NOT TO SCALE



LOTS 3 THRUT BLOCK 24, ORIGINAL TOWN OF KILLEEN, AS RECORDED IN VOL. 49, PG. 58 DEED RECORDS OF BELL COUNTY, TEXAS

AVENUE G

(201 ROW)

AVENUE G

(202 ROW)

AVENUE G

(203 ROW)

AVENUE G

KNOW ALL MEN BY THESE PRESENTS, that SIDNEY SIMS and HAROLD WAYNE HERRING, whose address is 412 East Avenue G, Killeen, Texas, being the sole owners of that certain 0.396 acre tract out of the Alex Thompson Survey, Abstract No. 813, which is more fully described in the Dedication of the REPLAT OF LOTS 3, 4, 5, 6, & 7, BLOCK 24, ORIGINAL TOWN, KILLEEN, BELL COUNTY, TEXAS, as shown by the plat hereof, attached hereto, and made a part hereon, and approved by the Planning and Zoning Commission of the City of Killeen, Bell County, Texas, and SIDNEY SIMS and HAROLD WAYNE HERRING do hereby adopt said REPLAT OF LOTS 3, 4, 5, 6, & 7, BLOCK 24, ORIGINAL TOWN, KILLEEN, BELL COUNTY, TEXAS, as an Addition to the City of Killeen, Bell County, Texas, and hereby dedicates to said City of Killeen all streets, avenues, roads, drives and alleys shown on said plat, the same to be used as public thoroughfares and for the installation and maintenance of public utilities when and as authorized by the City of Killeen. The utility easements shown on said plat are dedicated to said City for the installation and maintenance of any and all public utilities, which the City may install or permit to be installed or maintained.

Y SIMS HAROLD WAYNE HERRING

BEFORE ME, the undersigned, a Notary Public in and for said County and State, on this day personally appeared Sidney Sims and Harold Wayne Herring, known to me to be the persons whose names are subscribed to the foregoing instrument and acknowledged to me that the same was the act of said Sidney Sims and Harold Wayne Herring, and that they executed the same for the purpose and consideration therein expressed.

NOTARY PUBLIC. STATE OF TEXAS

I, the undersigned, Chairman of the Planning and Zoning Commission of the City of Killeen, hereby certify that this minor subdivision plat, as shown hereon, conforms to the requirements and standards of the City of Killeen Subdivision Regulations and was duly approved by said Commission on the ______ day of _____ 19 ____.

CHAIRMAN, PLANNING AND ZONING COMMISSION

ATTEST: SECRETARY, PLANNING & ZONING COMMISSION

FILED FOR RECORD this 6 day of March, 19 87, in Cabinet B, Slide 59-A, Plat Records of Bell County, Texas.

VOL. 2274 PG. 445

KNOW ALL MEN BY THESE PRESENTS.

That I, GALE E. MITCHELL, Registered Public Surveyor, do hereby certify that I did prepare this plat from an actual and accurate survey of the land, that the corner monuments shown thereon were properly placed under my personal supervision in accordance with the subdivision regulations of the City of Killeen, Texas, and this subdivision is within the City Limits of Killeen, Texas.

Gale E. M. Registered No. 1602

Gale E. Mitchell Registered Public Surveyor

FINAL PLAT

REPLAT OF LOTS 3,4,5,6 \$7,

FB 881/9 32G5

REVISIONS

BLOCK 24, ORIGINAL TOWN,

No. Date

KILLEEN, BELL COUNTY, TEXAS

MITCHELL & ASSOCIATES,
ENGINEERING & SURVEYING

Killeen ENGINEERING & SURVEYIN

DEVELOPER:

DATE: SCALE: DRAWN BY: REF. NO.

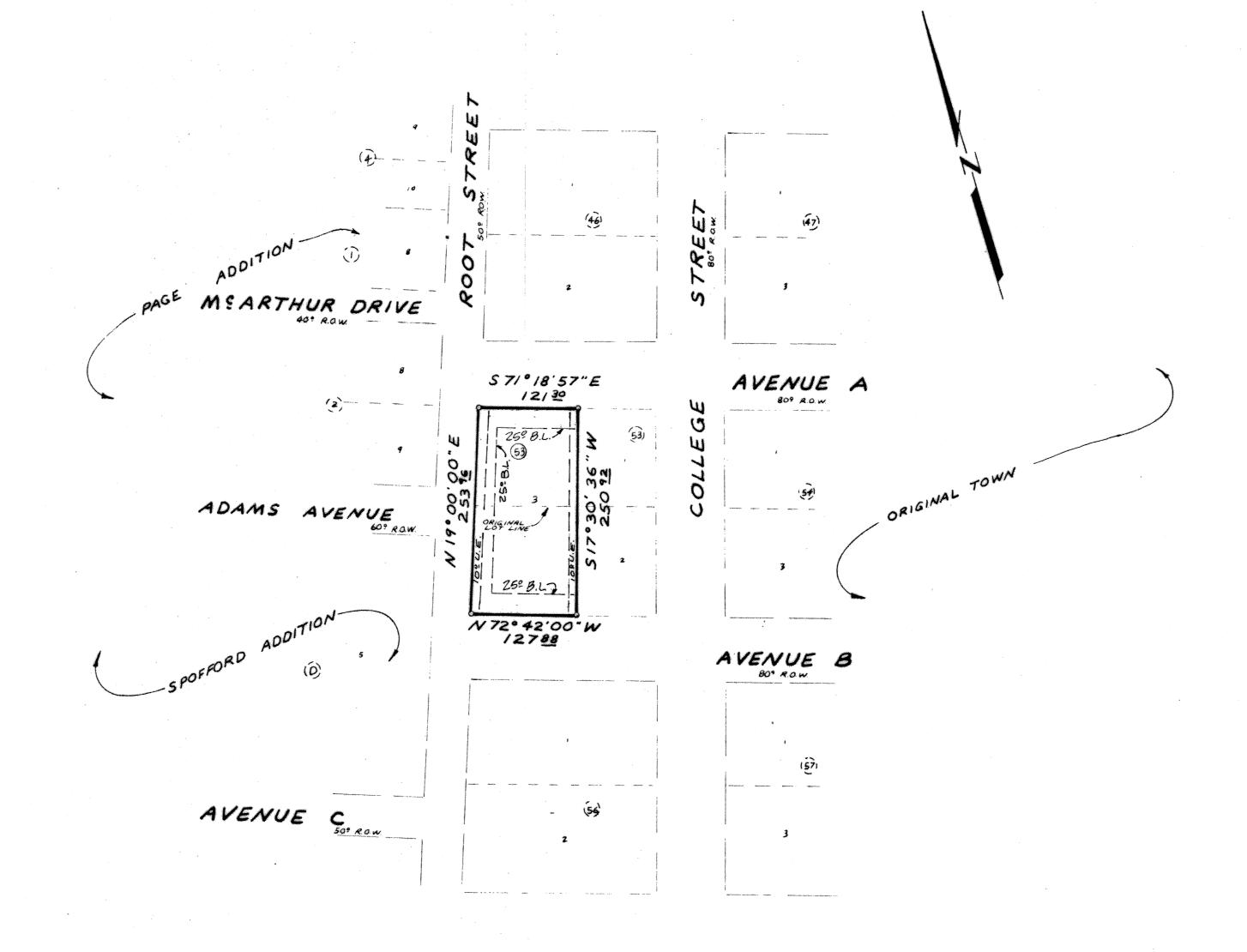
JAN. 87 /" = 100° 75 /75 /78 881/9

1 Lot 0.396 Acres

CONTRACTOR	AVE AVE BUS. HWY.	AVE.	E ATÉS	SF RR SS	THIS PROJEC

VICINITY MAP

Not to Scale



KNOW ALL MEN BY THESE PRESENTS, that Russell L. Davis and Rex C. Carlisle, whose address is 501 North 4th Street, Killeen, Texas, being the sole owners of that certain 0.722 acre tract out of the Alex Thompson Survey, Abstract No. 813, which is more fully described in the Replat of Part of Lots 1 and 2, Block 53, Original Town, Killeen, Bell County, Texas, as shown by the plat hereof, attached hereto, and made a part hereon and approved by the City Council of the City of Killeen, and Russell L. Davis and Rex C. Carlisle, do adopt said Replat of Part of Lots 1 and 2, Block 53, Original Town, Killeen, Bell County, Texas, as an Addition to the City of Killeen, and hereby dedicates to the City of Killeen, all streets, avenues, roads, drives and alleys shown on said plat, the same to used as public thoroughfares and for the installation and maintenance of public utilities when and as authorized by the City of Killeen. The utility easements shown on said plat are dedicated to the City of Killeen for the installation and maintenance of any and all public utilities, which the City may install or permit to be installed or maintained.

BEFORE ME, the undersigned, a Motary Public in and for said County and State, on this day personally appeared Russell J. Davis and Rex C. Carlisle, known to me to be the persons whose names are subscribed to the foregoing instrument and acknowledged to me that the same was the act of said Russell L. Davis and Rex C. Carlisle, and that they executed the same for the purpose and consideration therein expressed.

APPROVED this the 20th day of Navember of the City of Killeen, Bell County, Toxas.

FILED FOR RECORD this the $\frac{29}{\text{day of}}$ November, $\frac{19}{19}$ 84, Bell County, Texas, in Cabinet A, Slide 367-B, Plat Records of Bell County, Texas.

KNOW ALL MEN BY THESE PRESENTS \$

VOL. 2007 PG. 751

That I, Gale E. Mitchell, Registered Public Surveyor, do hereby certify that I did prepare this plat from an actual and accurate survey of the land, that the corner monuments shown thereon were properly placed under my personal supervision, in accordance with the subdivision regulations of the City of Killeen, Texas, and this subdivision is within the City Limits of Killeen.

Registered Public Surveyor

No. 1602

THIS PROJECT

VICINITY MAP

U.S. HWY 190 (BUSINESS)

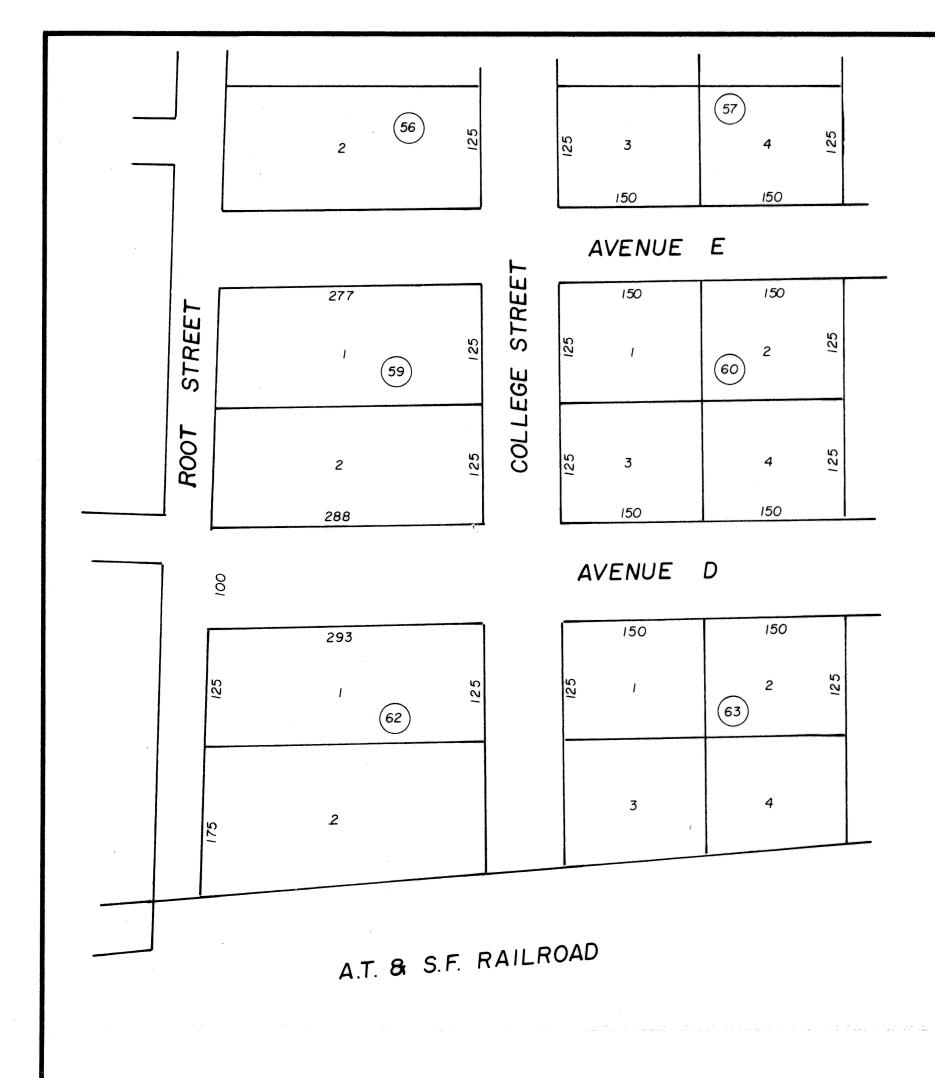
1 LOT 0.722 AC. FINAL PLAT

REPLAT OF PART OF LOTS I AND 2, BLOCK 53, ORIGINAL TOWN,

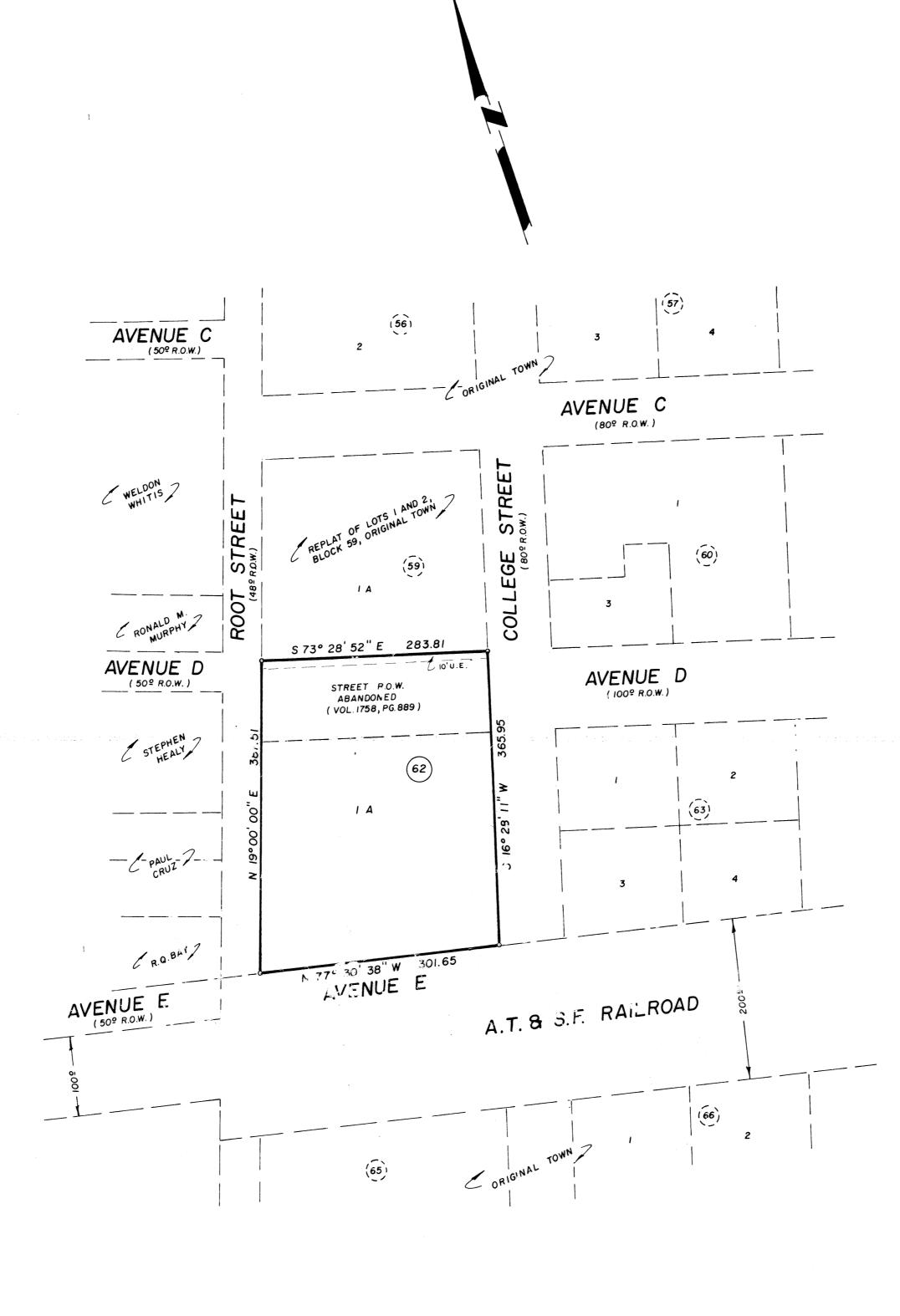
KILLEEN, BELL COUNTY, TEXAS

WATWOOD - MITCHELL, INC. ENGINEERING & SURVEYING

Temple, Texas DRAWN BY: REF. NQ. DWG. NO. 24278 2434-D SCALE: NOV. 84 | /" = 100°



LOTS I AND 2, BLOCK 62, ORIGINAL TOWN OF KILLEEN AS RECORDED IN VOLUME 49, PAGE 58, DEED RECORDS OF BELL COUNTY, TEXAS



KNOW ALL MEN BY THESE PRESENTS, that the CITY OF KILLEEN, whose address is P.O. BOX 1329, KILLEEN, TEXAS, 76540, being the sole owner of that certain 2.525 acres tract of land in Bell County, Texas, part of the Alex Thompson Survey, Abstract No. 813, which is more fully described in the Dedication of ORIGINAL TOWN SCHOOL ADDITION, as shown by the plat hereof, attached hereto, and made a part hereon, and approved by the City Council of the City of Killeen, Bell County, Texas, and the CITY OF KILLEEN does hereby adopt said ORIGINAL TOWN SCHOOL ADDITION, as an Addition to the City of Killeen, Bell County, Texas, and hereby dedicates to said City all streets, avenues, roads, drives and alleys shown on said plat, the same to be used as public thoroughfares and for the installation and maintenance of public utilities when and as authorized by the City of Killeen. The utility easements shown on said plat are dedicated to said City for the installation and maintenance of any and all public utilities, which the City may install or permit to be installed or maintained. ATTEST: CITY SECRETARY MAJOR E. BLAIR, MAYOR CITY OF KILLEEN BEFORE ME, the undersigned, a Notary Public in and for said County and State, on this day personally appeared MAJOR E. BLAIR, known to me to be the person whose name is subscribed to the foregoing instrument and acknowledged to me that the same was the act of said CITY OF KILLEEN, and that they executed the same for the purpose and consideration therein expressed. GIVEN UNDER MY HAND AND SEAL OF OFFICE, THIS _____ DAY OF _____, 19____. NOTARY PUBLIC STATE OF TEXAS APPROVED this the _____ day of _____, 19___, by the Planning Commission of the City of Killeen, Bell County, Texas. SECRETARY PLANNING COMMISSION CHAIRMAN, PLANNING COMMISSION day of APPROVED this the day of the City of Killeen, Bell County, Texas.

ATTEST: CITY SECRETARY MAYOR, CITY OF KILLEEN

FILED FOR RECORD this 30 day of Samue, 1992, in Cabinet 6, Slide 201-A, Plat Records of Bell County,

KNOW ALL MEN BY THESE PRESENTS,

That I, Gale E. Mitchell, Registered Professional Land Surveyor, do hereby certify that I did prepare this plat from an actual and accurate survey of the land, that the corner monuments shown thereon were properly placed under my personal supervision in accordance with the subdivision regulations of the City of Killeen, Texas, and this subdivision is within the City Limits of Killeen, Texas.

De Witall Gale E. Mitchell Registered Professional Land Surveyor No. 1602

ORIGINAL TOWN SCHOOL **ADDITION**

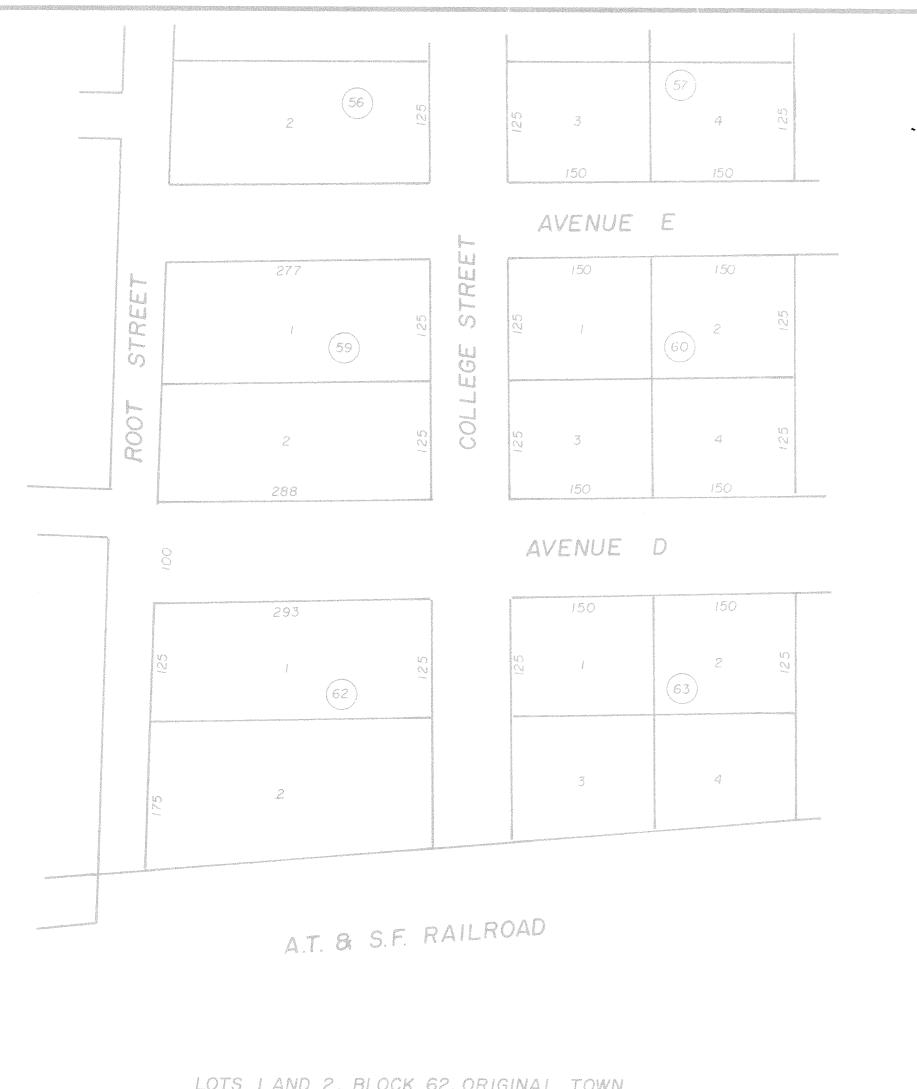
FINAL PLAT

I LOT

REVISIONS No. Date KILLEEN, BELL COUNTY, TEXAS ENGINEERING & SURVEYING DEVE SPER:

NOT TO SCALE

2.525 ACRES



LOTS I AND 2, BLOCK 62, ORIGINAL TOWN OF KILLEEN AS RECORDED IN VOLUME 49, PAGE 58, DEED RECORDS OF BELL COUNTY,

AVENUE C (80º R.O.W.) S 73° 28' 52" E 283.81 AVENUE D AVENUE D STREET ROW. ABANDONED (100º R.O W.) (VOL 1758, PG 889) STEPHEN - C-PAUL- 7---N 77° 30' 38' W 301.65 AVENUE E A.T. & S.F. RAILROAD

KNOW ALL MEN BY THESE PRESENTS, that the CITY OF KILLEEN, whose address is P.O. BOX 1329, KILLEEN, TEXAS, 76540, being the sole owner of that certain 2.525 acres tract of land in Bell County, Texas, part of the Alex Thompson Survey, Abstract No. 813, which is more fully described in the Dedication of ORIGINAL TOWN SCHOOL ADDITION, as shown by the plat hereof, attached hereto, and made a part hereon, and approved by the City Council of the City of Killeen, Bell County, Texas, and the CITY OF KILLEEN does hereby adopt said ORIGINAL TOWN SCHOOL ADDITION, as an Addition to the City of Killeen, Bell County, Texas, and hereby dedicates to said City all streets, avenues, roads, drives and alleys shown on said plat, the same to be used as public thoroughfares and for the installation and maintenance of public utilities when and as authorized by the City of Killeen. The utility easements shown on said plat are dedicated to said City for the installation and maintenance of any and all public utilities, which the City may or permit to be installed or maintained.

BEFORE ME, the undersigned, a Notary Public in and for said County and State, on this day personally appeared MAJOR E. BLAIR, known to me to be the person whose name is subscribed to the foregoing instrument and acknowledged to me that the same was the act of said CITY OF KILLEEN, and that they executed the same for the purpose and consideration therein expressed.

GIVEN UNDER MY HAND AND SEAL OF OFFICE, THIS 20th DAY OF



Relecce Civilion
NOTARY PUBLIC STATE OF TEXAS APPROVED this the 2540 day of November , 1991, by the Planning Commission of the City of Killeen, Bell County, Texas.

Deember APPROVED this the 10th day of Weember, 1991 the City Council of the City of Killeen, Bell County, Texas.

FILED FOR RECORD this 30th day in Cabinet B , Slide 221A

KNOW ALL MEN BY THESE PRESENTS,

That I, Gale E. Mitchell, Registered Professional Land Surveyor, do hereby certify that I did prepare this plat from an actual and accurate survey of the land, that the corner monuments shown thereon were properly placed under my personal supervision in accordance with the subdivision regulations of the City of Killeen, Texas, and this subdivision is within the City Limits of Killeen, Texas.



sae Withelf Gale E. Mitchell Registered Professional Land Surveyor No. 1602

REVISIONS



FINAL PLAT

ORIGINAL TOWN SCHOOL ADDITION

KILLEEN, BELL COUNTY, TEXAS

ENGINEERING & SURVEYING

2.525 ACRES No. Date DEVELOPER

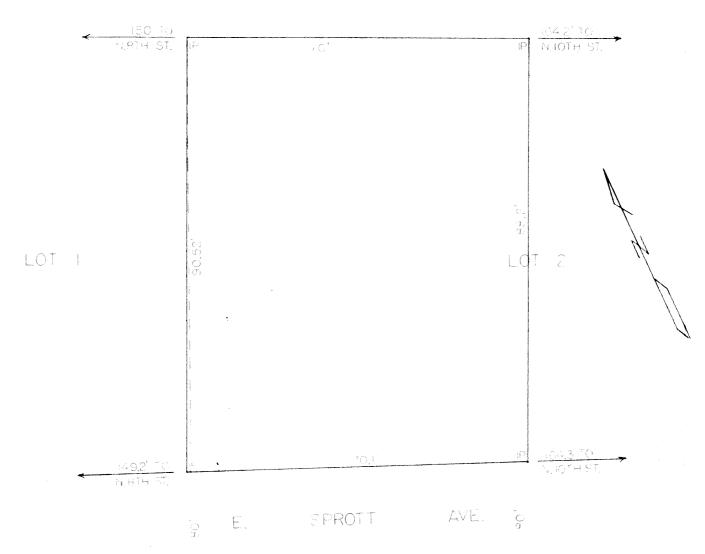
VICINITY MAP MOT TO SCALE

L BUS HWY 190

G.W.M.

DRAWN BY: REF. NO. DWG. NO.

E. RANCIER AVE.



I, M. A. MOSS, A REGISTENCH FLOREDSHOWAL ENGINEER OF THE STATE OF TEYAR DOCK TO BE THAT THE ARBIVE MEAT WAS MADE FROM FOR THE LITE. ARD IS CORRECT TO THE ELECTION OF THE LITE.

M. a. Mars

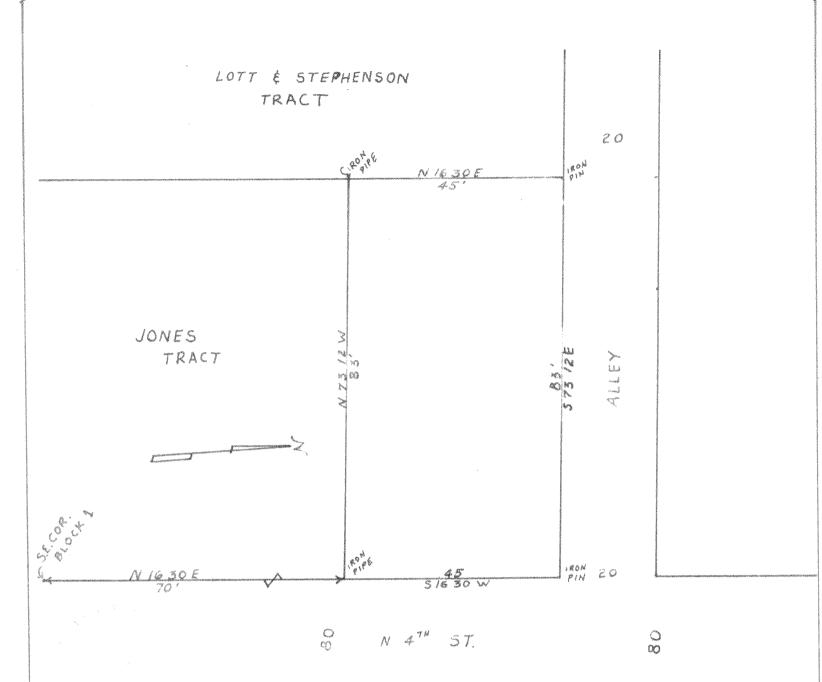
ELLIS HICKS

W. 70' OF, LOT 2, BLA, BL, ORIG.

TOWN OF KILLEEN, BELL CO., TEXAS

WE REPT 15, 1915

STALET 17 20



I, GLENN S. LEWIS, A REGISTERED PUBLIC SURVEYOR IN THE STATE OF TEXAS, DO HEREBY CERTIFY THAT THE ABOVE PLAT IS A SURVEY MADE ON THE GROUND, AND IS TRUE AND CORRECT TO THE BEST OF MY BELIEF AND KNOWLEDGE.

P. O. BOX 107 - Phone NAB-229/ KILLEEN, TEXAS MISS ETHEL BISHOP

E
MRS. EXA DAVIS
E. 83' OF THE N. 45'
LOT 4 BLK. 1
ORIG. TOWN OF KILLEEN
BELL COUNTY, TEXAS

SCALE I"- 20'
JUNE 3, 1960

